VCAG Meeting #6 February 9, 2011

February 7, 2011

Re: US 51 Environmental Impact Statement Project Vandalia Community Advisory Group (CAG)

The February 3 Vandalia CAG meeting postponed due to the weather has been rescheduled for Wednesday, February 9, from 6:00 to 8:00 pm. The meeting will be held at the Vandalia City Hall located at 431 W. Gallatin Street.

As stated in the earlier announcement, the meeting will include a review of public comments from the November 23rd Public Information Meeting, a review of revised resource impacts, a discussion of the memorandum sent to the Federal Highway Administration (FHWA), and a discussion of the upcoming meeting with the FHWA.

You will be contacted to verify your attendance. Feel free to e-mail Barbara Moore at Barbara.Moore@clark-dietz.com or call her at 217-373-8948 and let her know if you can or cannot attend. Thank you for taking the time to participate in the study and we look forward to seeing you on the 9th.

Sincerely,

Jerry Payonk Project Manager

cc: file, Matt Hirtzel (IDOT)

Attendance Roster – Vandalia CAG Members



4C-578

Community Advisory Group Meeting February 9, 2011 6:00 PM to 8:00 PM at Vandalia City Hall

| CAG Member | Representing | E-Mail Address | Present (Please initial) |
|---------------------|---|-------------------------------|-----------------------------|
| Greg Hubler | Homeowners within Corp Limits | | YA. W. |
| Steve Knebel | Carlyle Rd Area – Woodyard & Emerg. Services & Cnty Repres. | slknebel@sbcglobal.net | |
| Ron Lange | Carlyle Road Area - Woodyard | 618-846-2002 | |
| Keith Manley | Existing 51 Residents | janet manley@hotmail.com | |
| James Marlen | Agriculture / Farmers | wingmead@rocketmail.com | |
| Ron Marshel | Agriculture / Farmers | manager@fayettefb.com | |
| Mark Miller | Vandalia Park District | 900 N Locust St. 618-283-1029 | |
| Kevin Satterthwaite | | pineridge@pineridgehomes.net | KC3. |
| Greg Schal | Carlyle Road Area - Woodyard | | |
| Byron Sikma | Agriculture / Farmers | bsikma@southcentralfs.com | BSS |
| Russ Stunkel | Vandalia Correctional Center | 618-292-9187 | |
| Dale Timmerman | Historic District | | |
| Kathy Trexler | Homeowners - North Side | katrexler@newwavecomm.net | KIT |
| Jim Weaver | Carlyle Road Area - Woodyard | | |
| Mike Wehrle | Agriculture / Farmers | wehrleprop@yahoo.com | - h |
| Rich Well | School District 203 | rwell@fayette.k12.il.us | |
| Raymond Wosley | Carlyle Road Area - Woodyard | | |
| Anita Wuertz | Vandalia Park District / Airport | awuertz@sbcglobal.net | dw |
| William York | | wyork@icompass.us | |

Attendance Roster – Vandalia CAG Members



Community Advisory Group Meeting February 9, 2011 6:00 PM to 8:00 PM at Vandalia City Hall

| CAG Member | Representing | E-Mail Address | Present (Please initial) |
|---------------------|----------------------------------|------------------------------|-----------------------------|
| Walt Barenfanger | Environmental | Kaskas123@aol.com | |
| Charles Barenfanger | Local Business | cbarenfa@illwestern.com | |
| Harold Baumann | Homeowners within Corp Limits | HGB821@att.net | |
| Dean Black | Municipal | Deb1941@gmail.com | |
| Janet Bright | Homeowners – North Side | rbright@swetland.net | OB |
| Ernie Chappel | Historic District | echappel@thefnb.com | |
| Andy Craig | | craigexc@starband.net | |
| Ken Cripe | Agriculture / Farmers | | |
| Don Dolly | Homeowners – North Side | BearingsPlus@Gmail.com | ARD |
| Randy Edwards | | rudjana@sbcglobal.net | RS |
| Larry Emerick | Historic District | larry3365@yahoo.com | AB |
| Mike Gidcrimb | Carlyle Road Area – Woodyard | | |
| JoAnn Sasse Givens | Economic Development | econdev@vandaliaillinois.com | |
| Mayor Gottman | Municipal & Emergency Services | mayor@vandaliaillinois.com | April |
| Dennis Graumenz | | dgraumenz@yahoo.com | |
| Dave Hall | Religious / Ministerial Alliance | dave6402@gmail.com | Reh |
| Matt Hall | Vandalia School Board | | |



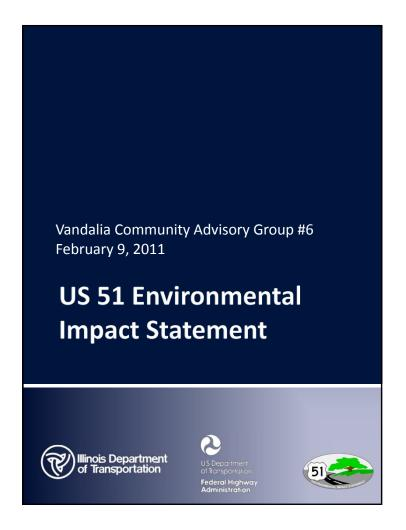


U.S. Route 51 Environmental Impact Statement

February 9, 2011 - Vandalia City Hall – CAG Meeting

Attendance Sign In Sheet for $\underline{\text{Non}}$ - Members of CAG

| JOE ELLISON | |
|-------------|---|
| | |
| | |
| | |
| | |
| | |
| | |
| | |
| | |
| | |
| | |
| | |
| | 2 |
| | |



Agenda Resource Impact Updates PIM Summary NEPA/404 Merger Meeting Next Steps Survey

Agenda Resource Impact Updates PIM Summary NEPA/404 Merger Meeting Next Steps Survey

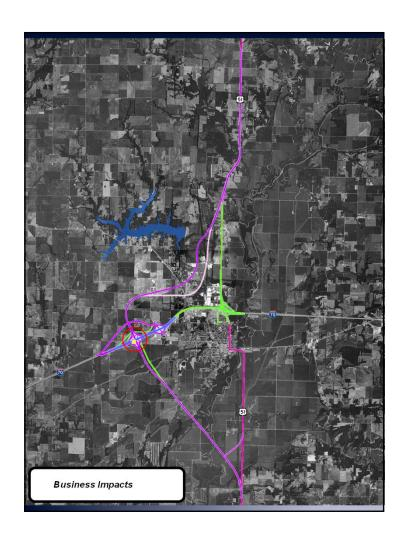
Resource Impact Updates


- Additional information received
 - Wetlands
 - Businesses
 - Ecologically sensitive sites
- Data collection is an ongoing process

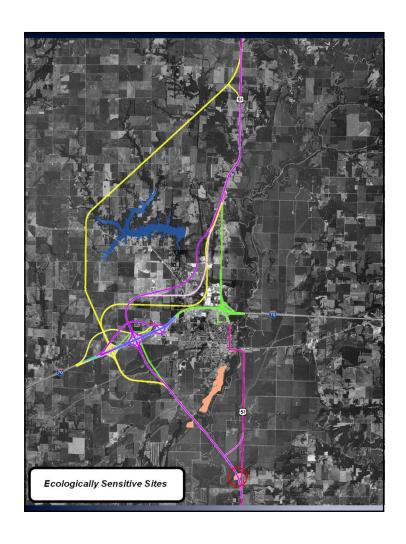






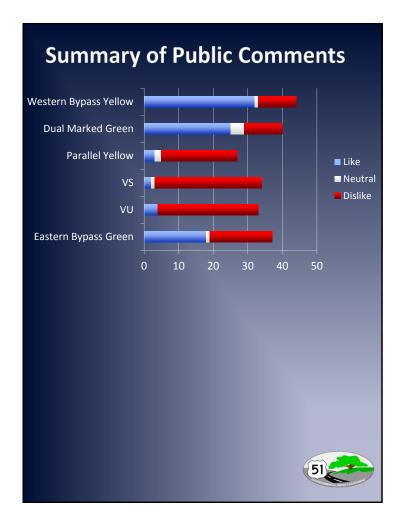


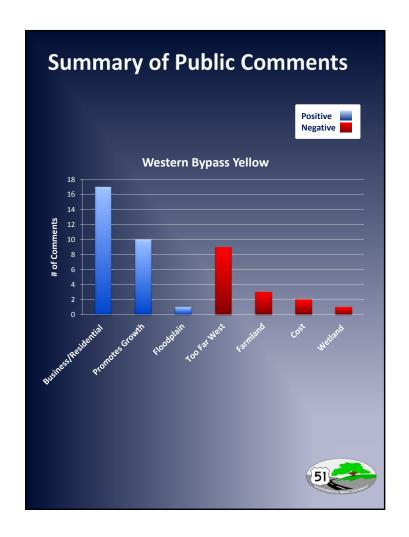


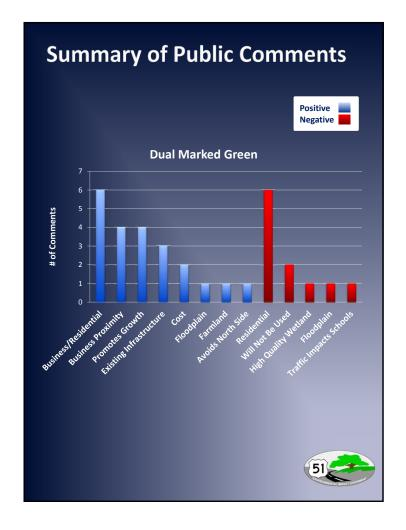


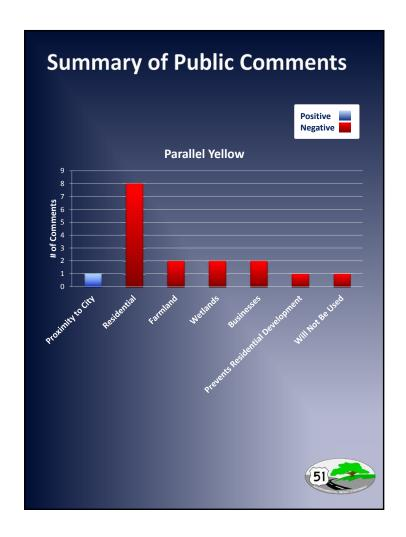
Agenda Resource Impact Updates PIM Summary NEPA/404 Merger Meeting Next Steps Survey

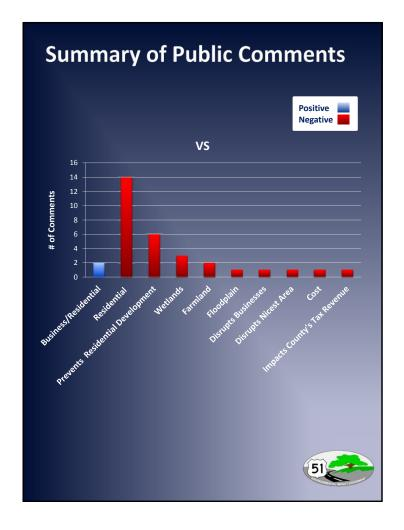
PIM Summary Public Information Meeting – November 23, 2010 ■ 104 attendees 54 total comments received

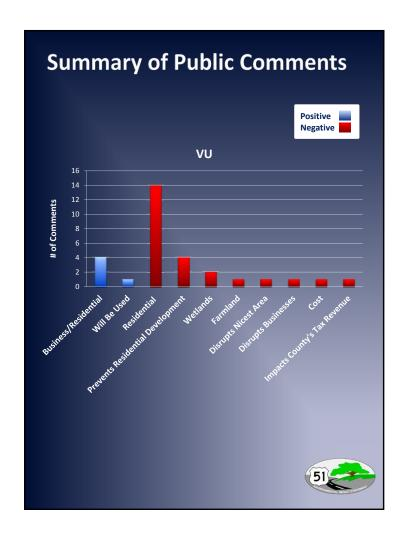


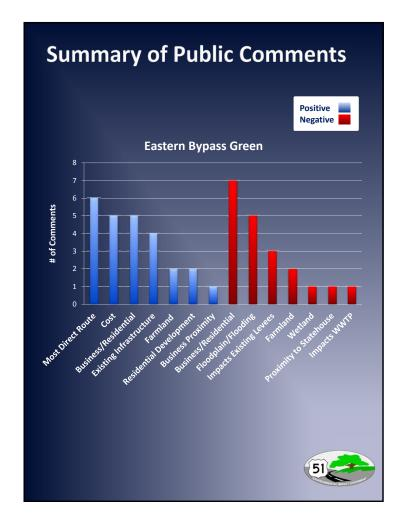


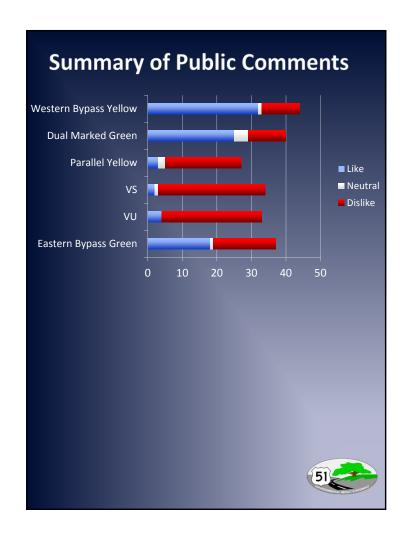


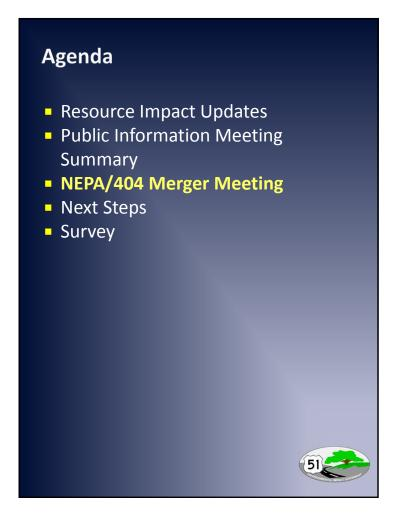












NEPA/404 Merger Meeting

- Memo to FHWA submitted January 2011
 - VCAG reorganization
 - Alignment development and evaluation
 - Resource impacts
 - Public comments

VU

 Recommended alternatives to be carried forward for detailed study in the DEIS

> Western Bypass Yellow Dual Marked Green VS



NEPA/404 Merger Meeting

February 15, 2011

Must obtain concurrence from each of the following agencies:

- Federal Highway Administration
- United States Environmental Protection Agency
- United States Army Corps of Engineers
- United States Fish & Wildlife Service
- Illinois Department of Agriculture
- Illinois Department of Natural Resources
- Illinois Historic Preservation Agency



Agenda

- Resource Impact Updates
- Public Information Meeting Summary
- NEPA/404 Merger Meeting
- Next Steps
- Survey



Next Steps

- Inform VCAG and public of NEPA/404 merger meeting results
- Study alternatives in detail in the DEIS
 - VCAG Meeting
- DEIS available for public review and comment



Agenda

- Resource Impact Updates
- Public Information Meeting Summary
- NEPA/404 Merger Meeting
- Next Steps
- Survey



Resource Impact Summary

| Resource | Western Bypass Yellow | Dual Marked Green | Parallel Yellow | S | U | Eastern Bypass Green |
|---------------------------------------|-----------------------------|-------------------------|--------------------|------|------|----------------------------|
| High Quality Wetlands (acres) | 5.5 | 16.3 | 12.3 | 7.6 | 5.7 | 12.3 |
| Wetlands (acres) | 31.3 | 11.5 | 11.3 | 18.2 | 12.0 | 44.4 |
| Floodplain (acres) | 55 | 123 | 95 | 89 | 66 | 241 |
| Prime & Important Farmland (acres) | 524 | 403 | 530 | 455 | 450 | 262 |
| Residences (number) | 7 | 9 | 14 | 9 | 9 | 36 |
| Businesses (number) | 0 | 6 | 0 | 1 | 1 | 17 |



US 51 Draft EIS December 2013

US 51 Partners, A Joint Venture

Meeting Notes

| Subject: Vandalia CAG Meeting Minutes | |
|--|--------------------------------------|
| Client: IDOT D7 | |
| Project: US 51 EIS | Project No: |
| Meeting Date: February 9, 2011, 6:00 pm to 7:30 pm | Meeting Location: Vandalia Town Hall |
| Notes by: JKT | |

Project Team Attendees: Sherry Phillips (IDOT), Matt Hirtzel (IDOT), Gary Welton (IDOT), Gene Beccue (IDOT), Rob Macklin (IDOT), Steve Corley (IDOT), Jennifer Mitchell (HDR), Jerry Payonk (CDI), Joyce Tanzosh (CDI)

See attached sign-in sheet for CAG member attendees

Topics Discussed: Resource Impact Updates, Vandalia Public Information Meeting (PIM), NEPA/404 Merger Meeting, Next Steps

Resource Impact Updates (Jerry Payonk and Joyce Tanzosh)

A series of slides summarizing the resource impact updates was displayed. Subsequent to the last VCAG meeting and Vandalia PIM, new information pertaining to wetlands and ecologically sensitive sites was received from the Illinois Natural History Survey (INHS) based on field visits conducted in 2010. Business impacts were updated based upon a field review by the project team. A summary of resource impact updates is as follows:

- Wetland impacts for all six alignments decreased based on additional information received from INHS. The order of magnitude of impacts remains generally the same.
- INHS identified ecologically sensitive sites in 2009 and were avoided by all six alignments during the VCAG alignment development process. In 2010, INHS identified one ecologically sensitive site south of Vandalia and west of existing US 51. The site contains an abundance of native plant species; no threatened or endangered species were identified by INHS. The ecologically sensitive site is also considered a high quality wetland and was included in the wetland impacts. All six alignments with the exception of Eastern Bypass Green equally impact the site identified in 2010 (3.4 acres of impact). Impacts to the site will be minimized, if feasible, through alignment refinement during the Draft Environmental Impact Statement (DEIS).
- Business impacts increased by one for three of the six alignments (Dual Marked Green, VS, and VU).
 The impacted business is Sloane Implements located south of I-70 and west of Interchange 63. The business will be considered for avoidance through alignment refinement

Data collection and impact analysis is an on-going process and will continue throughout the EIS process.

PIM Summary (Jerry Payonk and Joyce Tanzosh)

A series of slides summarizing the public comments received after the Vandalia PIM, held on November 23, 2010, was displayed. According to the sign-in sheets, 104 people attended the PIM, and 54 comments were received within a two week period following the PIM. The majority of commenter's preferred Western Bypass Yellow and Dual Marked Green. Eastern Bypass Green also received some public support. Parallel Yellow, VS, and VU received the least amount of public support. The most common reasons people listed for supporting or not supporting each alignment was graphically displayed.

Based on public comments and/or resource impacts, four alignments were selected by the project team as recommended alignments to be evaluated in detail in the DEIS. The recommended alignments are:

- Western Bypass Yellow
- Dual Marked Green
- VS
- VU

Parallel Yellow was eliminated because it received little public support and did not result in fewer environmental impacts when compared to the other five alignments. Although Eastern Bypass Green did receive some public support, it was eliminated due to high floodplain, wetland, business, and residential impacts.

NEPA/4040 Merger Meeting (Jerry Payonk and Joyce Tanzosh)

A series of slides summarizing the NEPA/404 Merger Meeting process was displayed. The project team submitted a memo to the Federal Highway Administration (FHWA) in January 2011. The memo detailed the VCAG reorganization process, alignment development and evaluation process, resource impacts, PIM, public comments, and the recommended alternatives to be carried forward into the DEIS. The memo will be reviewed by the FHWA and several State and Federal resource agencies prior to the February 15, 2011, NEPA/404 Merger Meeting. At the meeting, the project team will give a presentation to the FHWA and the agencies detailing the findings in the memo, and seek concurrence on the four recommended alignments to be carried into the DEIS. Each agency must give concurrence on each of the four alignments. It is possible that the agencies will choose to eliminate an alignment.

Postscript: The project team received concurrence to study all four alignments in the DEIS at the February 15, 2011, NEPA/404 Merger Meeting.

Next Steps (Jerry Payonk and Joyce Tanzosh)

The project team will notify the CVAG members of the results of the NEPA/404 Merger Meeting via email. The project team will study the concurred upon alignments in detail in the DEIS during 2011. VCAG meetings will be held less frequently during that time, and will be scheduled on an as-needed basis as specific issues arise. The DEIS will be issued in 2012 and will be available for public review and comment.

Survey (Jennifer Mitchell)

The VCAG members participated in an interactive survey in which each member received an electronic responder, or clicker. Attendees were presented with multiple-choice questions through a slideshow. Each person responded to the question by pressing a button on the clicker that corresponded to their desired answer. Following each question, a chart showing how the group answered was displayed for the audience to provide immediate feedback.

The questions and results are as follows:

Question 1: Which interest area do you represent on the Vandalia CAG?

| a. | Local Business or Economic Development | 3 responses | 25% |
|----|---|----------------|-----|
| b. | Historic District | 1 responses | 8% |
| C. | Homeowner- North Side | 1 responses | 8% |
| d. | Homeowner – Corporate Limits | 0 response | 0% |
| e. | Homeowner – Carlyle Road/Woodyard | 0 response | 0% |
| f. | Homeowner – Existing US 51 | 1 response | 8% |
| g. | Agriculture/Environment | 2 responses | 17% |
| h. | Municipal/Elected Official | 0 response | 0% |
| i. | Ministerial Alliance/School Board/Park District/Oth | er 4 responses | 33% |

Question 2: How often have you discussed the CAG's efforts with representatives of your interest area?

| a. | Many times a day | 0 response | 0% |
|----|----------------------|--------------|-----|
| b. | Several times a week | 2 responses | 15% |
| C. | Few times a month | 11 responses | 85% |
| d. | Never | 0 response | 0 |

Question 3: What location would you consider to be your residence in the Vandalia area?

| a. | North of I-70 | 7 response | 54% |
|----|-------------------------------|-------------|-----|
| b. | Between I-70 and Randolph St. | 3 responses | 23% |
| C. | South of Randolph St. | 1 response | 8% |
| d. | Outside of the Vandalia area | 2 responses | 15% |

Question 4: Where do you work?

| a. | In the Vandalia area | 11 responses | 92% |
|----|------------------------------|--------------|-----|
| b. | Outside of the Vandalia area | 1 response | 8% |
| C. | Do not work/Retired | 0 response | 0% |

Question 5: How often do you travel outside of the Vandalia area?

| a. | Every day | 2 responses | 15% |
|----|----------------------|-------------|-----|
| b. | Few times a week | 4 responses | 31% |
| C. | Few times a month | 7 responses | 54% |
| d. | Once a month or less | 0 response | 0% |

Question 6: What resource is most important to you?

| a. | Business | 6 responses | 46% |
|----|-------------|-------------|-----|
| b. | Residential | 7 responses | 54% |
| C. | Wetland | 0 responses | 0% |
| d. | Agriculture | 0 responses | 0% |
| e. | Floodplain | 0 responses | 0% |
| f. | Other | 0 responses | 0% |

Question 7: Which if the six US 51 alternatives best meets the needs of Vandalia?

| Western Bypass Yellow | 9 responses | 69% |
|-----------------------|---|---|
| Dual Marked Green | 1 response | 8% |
| Parallel Yellow | 0 response | 0% |
| VS | 0 response | 0% |
| VU | 2 response | 15% |
| Eastern Bypass Green | 1 response | 8% |
| | Dual Marked Green Parallel Yellow VS VU | Dual Marked Green 1 response Parallel Yellow 0 response VS 0 response VU 2 response |

Question 8: Which if the four remaining US 51 alternatives best meets the needs of Vandalia?

| a. | Western Bypass Yellow | 10 responses | 83% |
|----|-----------------------|--------------|-----|
| b. | Dual Marked Green | 1 response | 8% |
| С. | VS | 0 response | 0% |
| d. | VU | 1 response | 8% |

Closing

The VCAG members were invited to browse exhibits showing the six alignments and a table listing the updated resource impacts, and to ask the project team questions.



February 16, 2011

Dear Vandalia CAG Member:

As discussed at our last CAG meeting on February 9^{th,} we received concurrence from the Federal Highway Administration and the regulatory agencies to continue study on four alternatives at the NEPA/404 Merger Meeting on Tuesday, February 15th. These alternatives are:

- Western Bypass Yellow
- Dual Marked Green
- Modified VS
- Modified VU

Through the rest of 2011, we will be developing the Draft Environmental Impact Statement (DEIS) and examining these four alternatives in greater detail. CAG meetings will be held less frequently during this time, and will be scheduled on an as-needed basis to discuss specific alignment issues. Thank you for your continued participation in the Vandalia Community Advisory Group.

Sincerely,

øerry Payonk Project Manager

VCAG Meeting #7 July 20, 2011

From: Jerald T. Payonk

Sent: Tuesday, February 05, 2013 8:41 AM

To: kaskas123@aol.com; cbarenfa@illwestern.com; HGB821@att.net; deb1941@gmail.com;

> rbright@swetland.net; echappel@thefnb.com; craigexc@starband.net; BearingsPlus@Gmail.com; rudjana@sbcglobal.net; larry3365@yahoo.com;

econdev@vandaliaillinois.com; mayor@vandaliaillinois.com;

lpaslay@vandaliaillinois.com; dgraumenz@yahoo.com; dave6402@gmail.com; slknebel@sbcglobal.net; janet_manley@hotmail.com; wingmead@rocketmail.com; manager@fayettefb.com; pineridge@pineridgehomes.net; bsikma@southcentralfs.com;

katrexler@newwavecomm.net; wehrleprop@yahoo.com; rwell@fayette.k12.il.us; awuertz@sbcglobal.net; wyork@icompass.us; bonjoe1@earthlink.net; dale@timmco.us

Megan T. Murray; Joyce K. Marzano Cc:

US 51 EIS - Vandalia Community Advisory Group Meeting Subject:

Dear Vandalia CAG Member:

The last VCAG meeting was held in July of 2011. Since that time the project team has continued to refine the four remaining Vandalia alternatives in an effort to simplify the proposed interchanges and to further minimize impacts.

VCAG Meeting #8 is scheduled for Wednesday February 13, 2013 at the Holiday Inn Conference Room (21 Mattes Ave.) from 6:00pm to 8:00pm. The purpose of the meeting is to present the alternative refinements, seek your input, and bring you up to date on the project in general.

We will be calling you early next week to verify attendance. Feel free to e-mail Megan Murray at megan.murray@clarkdietz.com or call her at 217-373-8903 and let her know if you can or cannot attend.

Thank you and we look forward to seeing you.

Jerry


Jerald T. Payonk, P.E.

Executive Vice President Clark Dietz, Inc. - Engineers 125 West Church Street Champaign, IL 61820 217.373.8945 - office 217.373.8923 - fax 217.493.2023 - cell jerry.payonk@clarkdietz.com

www.clarkdietz.com

Please consider the environment before printing this e-mail.

Attendance Roster – Vandalia CAG Members



Community Advisory Group Meeting #13 July 20, 2011: 6:00 PM to 8:00 PM - Mother of Dolors Parish Center

| July | ZU, ZUII, 0.00 PIVI (| o 8:00 PM – Mother of Dolors | s ransh Center | Present |
|------|-----------------------|--|------------------------------|---------------------|
| | CAG Member | Representing | E-Mail Address | (Please initial) |
| 1 | Walt Barenfanger | Environmental | Kaskas123@aol.com | |
| 2 | Charles Barenfanger | Local Business | cbarenfa@illwestern.com | |
| 3 | Harold Baumann | Homeowners within Corp Limits | HGB821@att.net | |
| 4 | Dean Black | Municipal | Deb1941@gmail.com | |
| 5 | Janet Bright | Homeowners – North Side | rbright@swetland.net | SB |
| 6 | Ernie Chappel | Historic District | echappel@thefnb.com | 9 |
| 7 | Andy Craig | | craigexc@starband.net | |
| 8 | Ken Cripe | Agriculture / Farmers | | |
| 9 | Don Dolly | Homeowners – North Side | BearingsPlus@Gmail.com | DRD |
| 10 | Randy Edwards | | rudjana@sbcglobal.net | RE |
| 11 | Larry Emerick | Historic District | larry3365@yahoo.com | 48 |
| 12 | Mike Gidcrimb | Carlye Road Area – Woodyard | | |
| 13 | JoAnn Sasse Givens | Economic Development | econdev@vandaliaillinois.com | |
| 14 | Mayor Gottman | Municipal & Emergency Services | mayor@vandaliaillinois.com | ff ff |
| 15 | Dennis Graumenz | | dgraumenz@yahoo.com | |
| 16 | Dave Hall | Religious / Ministerial Alliance | | Sh |
| 17 | Matt Hall | Vandalia School Board | | 1/1/ |
| 18 | Greg Hubler | Homeowners within Corp Limits | | MAA |
| 19 | Steve Knebel | Carlyle Road Area – Woodyard & Emergency Services & County Representatives | slknebel@sbcglobal.net | J V V |
| 20 | Ron Lange | Carlyle Road Area - Woodyard | 618-846-2002 | |
| | US 51 Draft EIS | December 2013 | 4C- | 602 |

Attendance Roster – Vandalia CAG Members



Community Advisory Group Meeting #13
July 20, 2011; 6:00 PM to 8:00 PM – Mother of Dolors Parish Center

| CAG Member | | Representing | E-Mail Address | Present (Please initial) |
|------------|---------------------|----------------------------------|-------------------------------|--------------------------------|
| 21 | Keith Manley | Existing 51 Residents | janet manley@hotmail.com | ズファ |
| 22 | James Marlen | Agriculture / Farmers | wingmead@rocketmail.com | , |
| 23 | Ron Marshall | Agriculture / Farmers | manager@fayettefb.com | |
| 24 | Mark Miller | Vandalia Park District | 900 N Locust St. 618-283-1029 | |
| 25 | Kevin Satterthwaite | | pineridge@pineridgehomes.net | |
| 26 | Greg Schal | Carlyle Road Area - Woodyard | | |
| 27 | Byron Sikma | Agriculture / Farmers | bsikma@southcentralfs.com | |
| 28 | Russ Stunkel | Vandalia Correctional Center | 618-292-9187 | |
| 29 | Dale Timmerman | Historic District | | |
| 30 | Kathy Trexler | Homeowners - North Side | katrexler@newwavecomm.net | |
| 31 | Jim Weaver | Carlyle Road Area - Woodyard | | |
| 32 | Mike Wehrle | Agriculture / Farmers | wehrleprop@yahoo.com | MW |
| 33 | Rich Well | School District 203 | 618 267 5404 | |
| 34 | Anita Wuertz | Vandalia Park District / Airport | awuertz@sbcglobal.net | |
| 35 | Raymond Wosley | Carlyle Road Area - Woodyard | | |
| 36 | William York | ., | wyork@icompass.us | |
| 37 | ELLISON, JOE | | 777 21112 21112 22112 2 | |
| 38 | STEWART Rus | sell | | |
| 39 | Stewart, Juli | e/ | | |
| 40 | OSST DIGHTEIS 47 | December 2013 | 4C-60 | 3 |









US 51 Partners, A Joint Venture

Meeting Notes

| Subject: Vandalia CAG Meeting Minutes | |
|---|------------------------------------|
| Client: IDOT D7 | |
| Project: US 51 EIS | Project No: |
| Meeting Date: July 20, 2011, 6:00 pm to 7:30 pm | Meeting Location: Mother of Dolors |
| Notes by: JKT | |

Project Team Attendees: Sherry Phillips (IDOT), Matt Hirtzel (IDOT), Gary Welton (IDOT), Gene Beccue (IDOT), Rob Macklin (IDOT), Steve Corley (IDOT), John Lazzara (HDR), Jerry Payonk (CDI), Joyce Tanzosh (CDI), Jamie Tunnel Bents (H&H)

See attached sign-in sheet for CAG member attendees

Topics Discussed: Refined Alignments

Refined Alignments

The refined alignments, including interchange locations and proposed east-west arterial, residential, and commercial access locations in Vandalia were displayed on a series of exhibits. A small-scale image showing the proposed US-51/I-70 interchanges were displayed on a series of exhibits. The project team encouraged the VCAG members to review the alignments and provide comments, particularly on access locations. The project team encouraged the VCAG members to attend the Public Information Meeting scheduled for July 27, 2011, at Mother of Dolors, and to notify their neighbors of the meeting.

Jamie Tunnel Bents provided an update on noise collection in Vandalia. The project team was scheduled to collect data in the field on July 21 and 22 using the noise monitor to collect existing noise level readings. Jamie gave a brief demonstration showing how the noise monitor worked for those interested.

125 West Church Street Champaign, IL 61820 VCAG Meeting #8 February 13, 2013 From: Jerald T. Payonk

Sent: Tuesday, February 05, 2013 8:41 AM

To: kaskas123@aol.com; cbarenfa@illwestern.com; HGB821@att.net; deb1941@gmail.com;

> rbright@swetland.net; echappel@thefnb.com; craigexc@starband.net; BearingsPlus@Gmail.com; rudjana@sbcglobal.net; larry3365@yahoo.com;

econdev@vandaliaillinois.com; mayor@vandaliaillinois.com;

lpaslay@vandaliaillinois.com; dgraumenz@yahoo.com; dave6402@gmail.com; slknebel@sbcglobal.net; janet_manley@hotmail.com; wingmead@rocketmail.com; manager@fayettefb.com; pineridge@pineridgehomes.net; bsikma@southcentralfs.com;

katrexler@newwavecomm.net; wehrleprop@yahoo.com; rwell@fayette.k12.il.us; awuertz@sbcglobal.net; wyork@icompass.us; bonjoe1@earthlink.net; dale@timmco.us

Megan T. Murray; Joyce K. Marzano Cc:

US 51 EIS - Vandalia Community Advisory Group Meeting Subject:

Dear Vandalia CAG Member:

The last VCAG meeting was held in July of 2011. Since that time the project team has continued to refine the four remaining Vandalia alternatives in an effort to simplify the proposed interchanges and to further minimize impacts.

VCAG Meeting #8 is scheduled for Wednesday February 13, 2013 at the Holiday Inn Conference Room (21 Mattes Ave.) from 6:00pm to 8:00pm. The purpose of the meeting is to present the alternative refinements, seek your input, and bring you up to date on the project in general.

We will be calling you early next week to verify attendance. Feel free to e-mail Megan Murray at megan.murray@clarkdietz.com or call her at 217-373-8903 and let her know if you can or cannot attend.

Thank you and we look forward to seeing you.

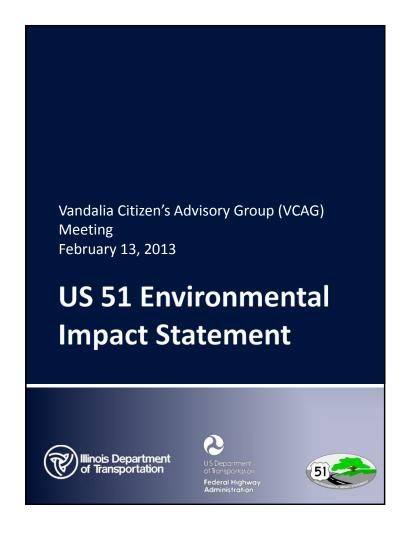
Jerry

Jerald T. Payonk, P.E.

Executive Vice President Clark Dietz, Inc. - Engineers 125 West Church Street Champaign, IL 61820 217.373.8945 - office 217.373.8923 - fax 217.493.2023 - cell jerry.payonk@clarkdietz.com

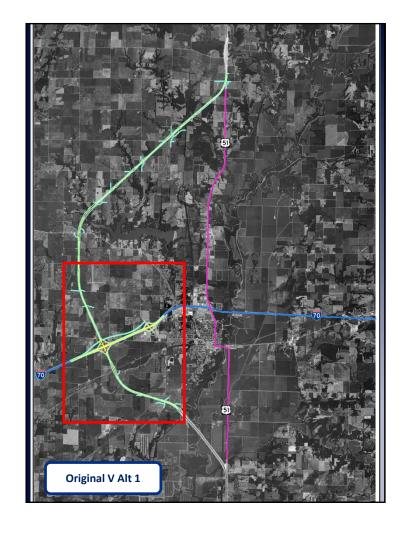
www.clarkdietz.com

Please consider the environment before printing this e-mail.

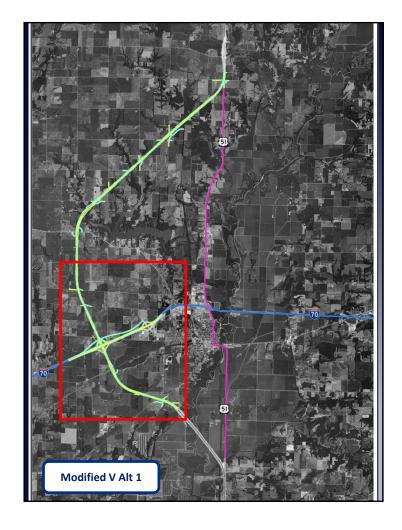


Alignment Modifications Interchange modifications System-to-system Collector-Distributor (CD) roads Community context

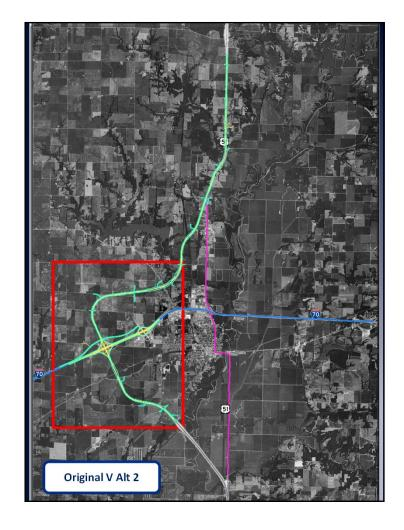


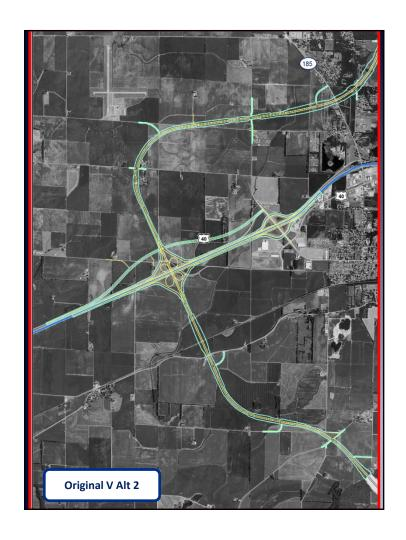


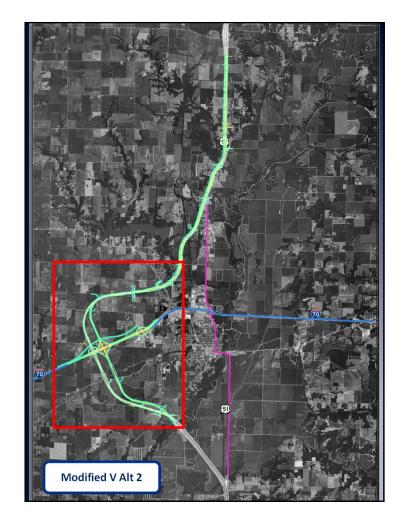




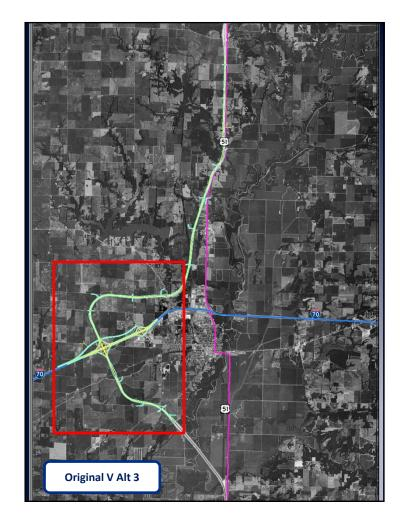




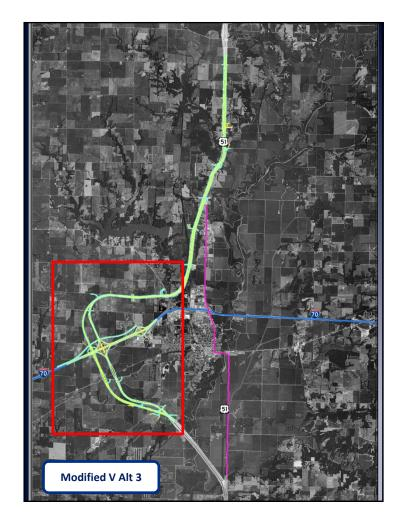




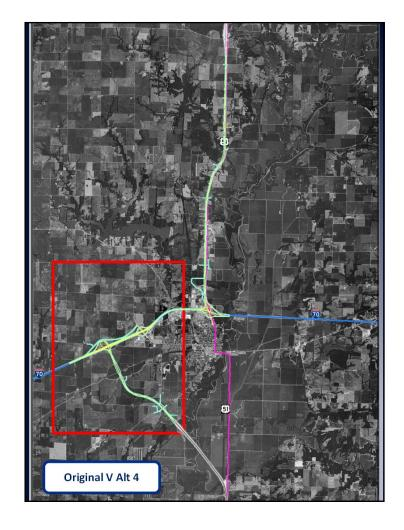




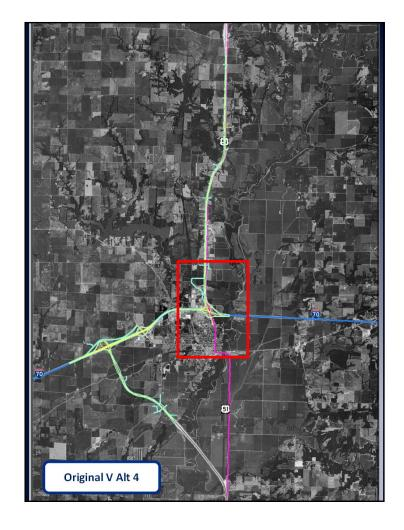


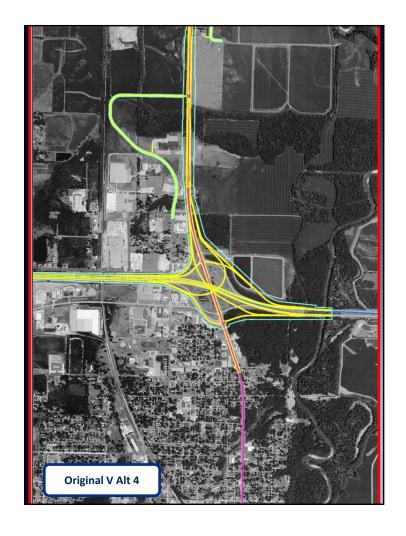


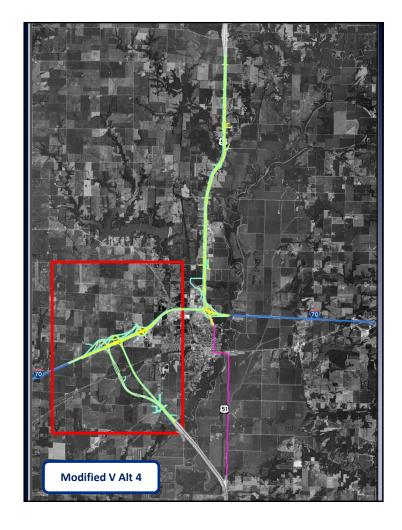




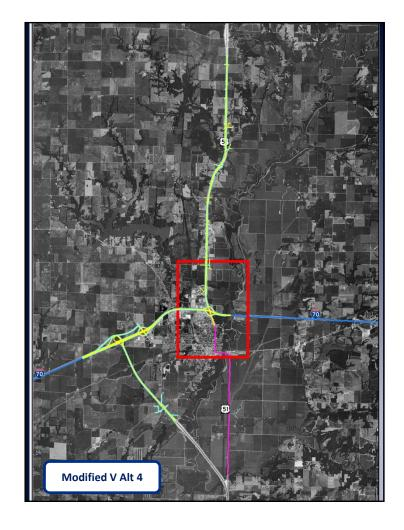


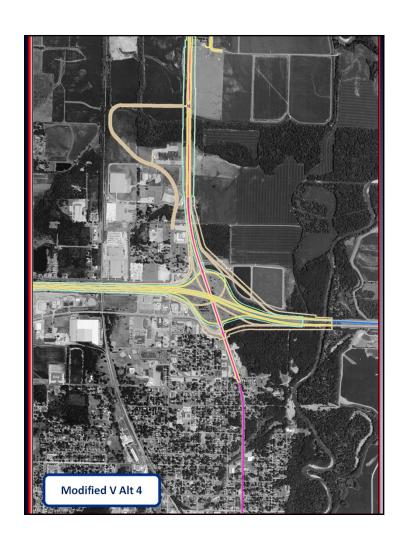












NEPA/404 Merger Meeting

February 20, 2013

Seeking concurrence on

- Modified V Alt 1
- Modified V Alt 2
- Modified V Alt 3
- Modified V Alt 4

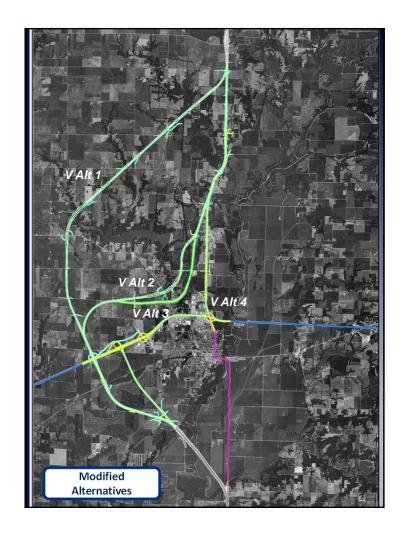
Eliminate original alternatives from further consideration

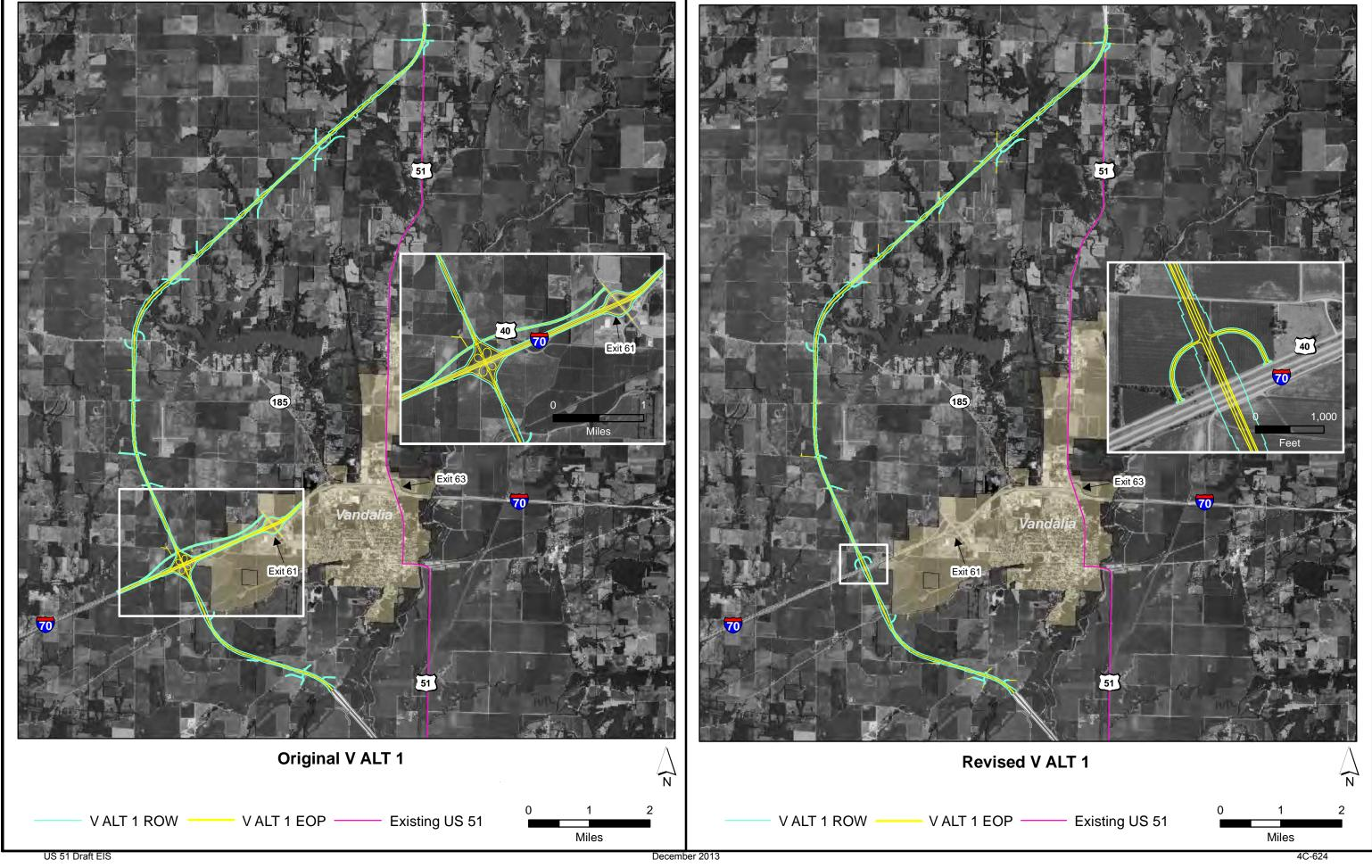


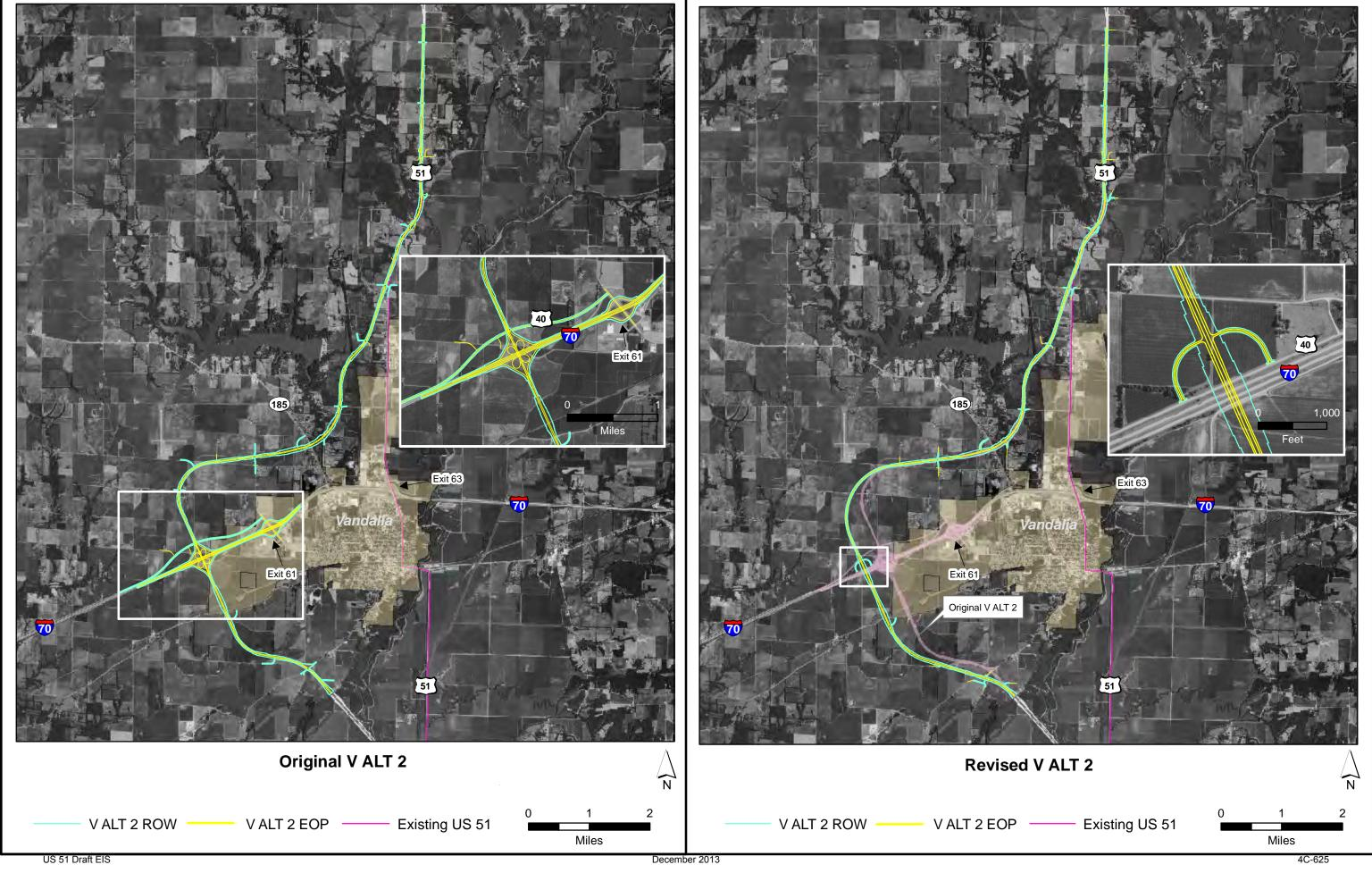
Next Steps

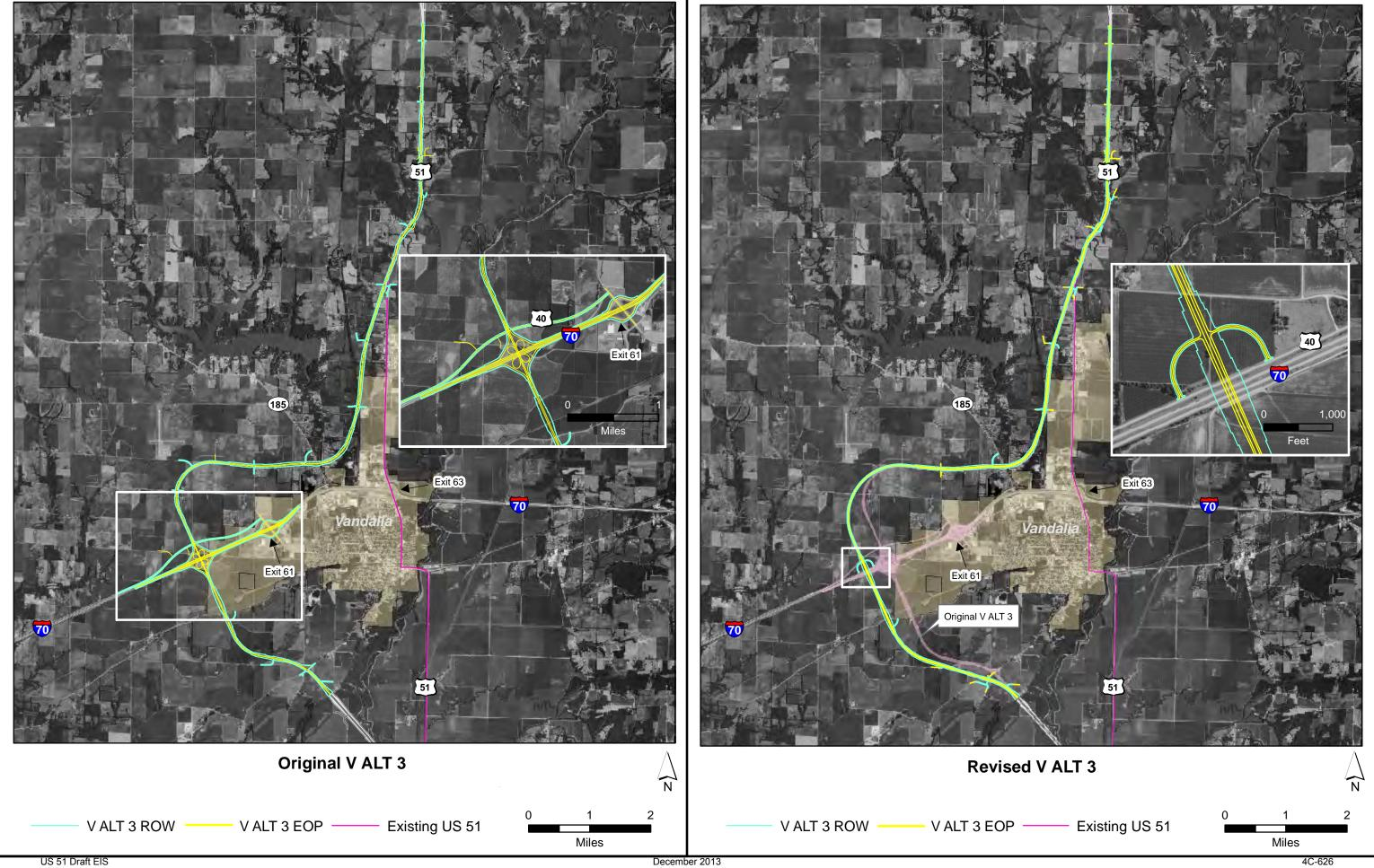
- DEIS available for public review
- Public Information Meeting

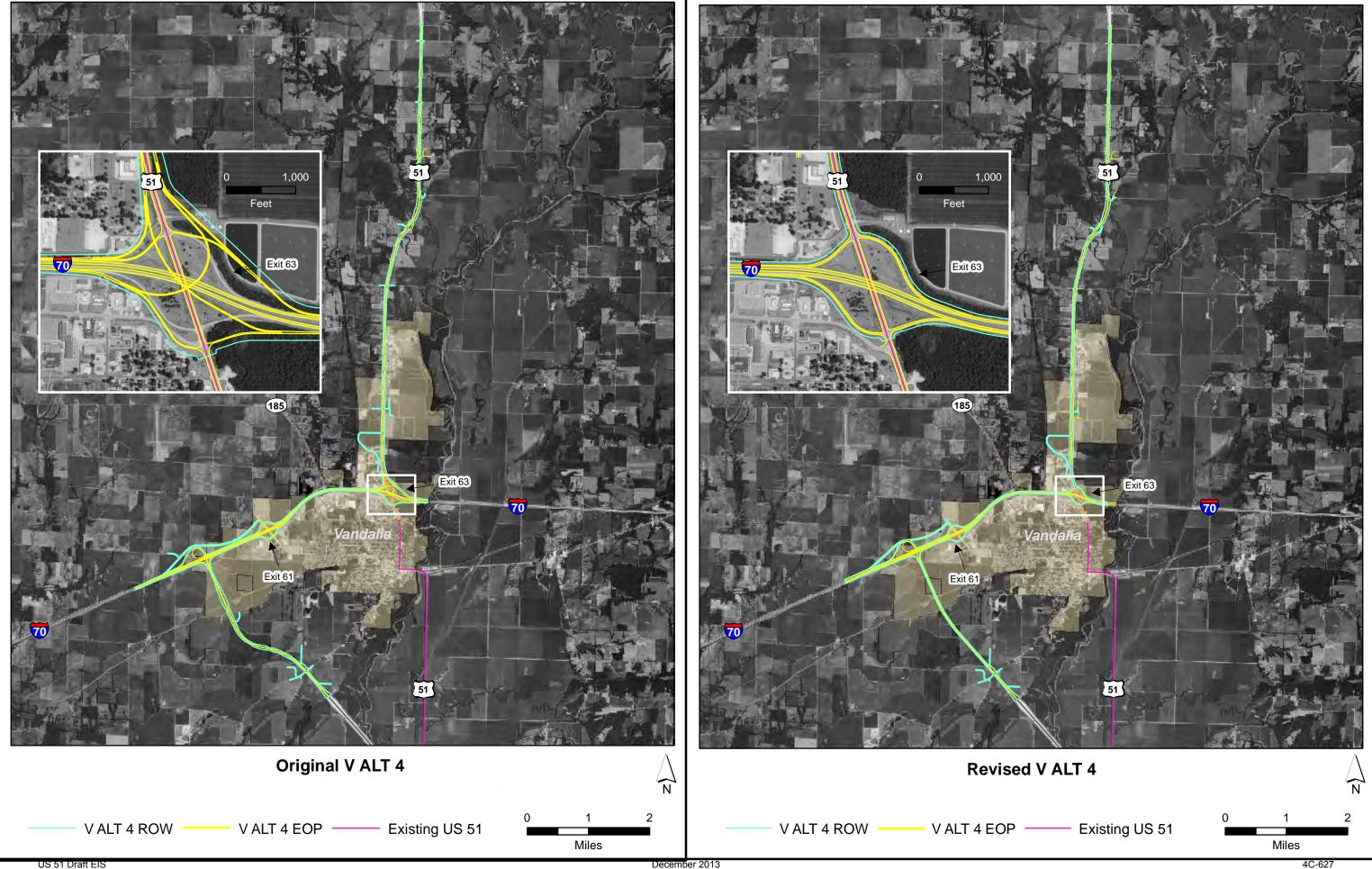














U.S. 51 ENVIRONMENTAL IMPACT STATEMENT

Vandalia CAG Meeting

February 13, 2013 - 6:00 - 8:00 PM





| Kein Satkerthuate | ADDRESS | E-MAIL Kevin a pieridy hous net |
|---|-------------------------------------|---|
| Mayor Ricky J. Gothman | 2305 Kewen Street Vandalis Il 62471 | |
| Di Dely | 2208 Kim Dr. Vandolei Ulle | bearings Plus @ gm oil. Com |
| Larry Emerick | Rt 3 Box 466 Vandalia | larry 7365@ yahow com |
| Ran Marshel | 1125 N Sunset Vanda | |
| Ken C Cripe | POBOx96 Vandalia, IL. | |
| RANDY EDWARDS | 921 N. 10th ST, VAN. IC | |
| Thegg a. Hubber | 318 S. 2 MB ST. VAN. IL | |
| Staff Kiddel | 2705 W. ST CONES AVR. | |
| Jon Thillips | FRZ BORZYY VANOALIA, IL. | |
| JOEELLKON | 2089 ILLINI AVE VANDALIA, IL. | |
| Ront and Dught Kesthers Janet Manley | RR#3 BOX 37 Perendalia IL. | jbright@nwcable.net jaret_marky@hotmail.com 40-628 |

VCAG Meeting #9 June 11, 2013

US 51 Partners, A Joint Venture



May 29, 2013

Re:

US 51 Environmental Impact Statement Project Vandalia Community Advisory Group (CAG)

The next meeting of the Vandalia CAG is scheduled for Tuesday, June 11, from 6:00 to 8:00 pm. The meeting will be at the Vandalia City Hall located at 431 West Gallatin.

The purpose of the meeting is to review the remaining alternatives in Vandalia, and discuss the environmental and community impacts resulting from the alternatives. We will seek input from CAG members regarding which alternative should be eliminated and which should be selected as the preferred alternative to carry forward.

You will be contacted to verify your attendance. Feel free to e-mail Megan Murray at megan.murray@clarkdietz.com or call her at 217-373-8903 and let her know if you can or cannot attend. Thank you for taking the time to participate in the study and we look forward to seeing you.

Since ely,

derry Payonk Project Manager

cc: file, Matt Hirtzel (IDOT)





U.S. 51 ENVIRONMENTAL IMPACT STATEMENT

Sign-In Sheet

Vandalia Citizens Advisory Group (VCAG) Meeting

Tuesday June 11, 2013

6:00 - 8:00 PM



| NAME | ORGANIZATION | ADDRESS | PHONE | E-MAIL |
|---------------------|-------------------|-----------------------|------------------|----------------------------|
| GREGG Hubler | EAST-South side | 318 5. 2 XP ST. | 618-283-2566 | |
| Dennis Graumenz | Route 185 N. | RR3 Box 970 Vondolia | 618-292.0011 | Agraumenz @ Yahoo, com |
| D Duly | Durwoods | 2208 K!m Dr. Vanda | 1'a 618-283-2953 | bearings pluse gmail. Com |
| Byron Silkma | South Contral FS | 1800 Hillsburg Rd | 618-283-1876 | bsilena Osunthant-1175. a. |
| Kirth Manley | RT51 North | LR3 Bo x 37 | 618-283-3187 | |
| LarreyEmerick | R+J(North | PN 3 BOX 966 | 68-207-9144 | |
| JERRY SWARM | CITY VONALIA | 112 W MADISON | 619-283-3620 | |
| RANDY EDWARDS | | 921 N. 10 \$T - VAN | 618-267-2581 | |
| Einie Chappel | FNB- VANAMA | 1222 BOX 234B, RAUSEY | · 283-1141 | echapel@thefub.com |
| Mayor Kinky Dollman | City of Vandalia. | | 293-1198 | |



U.S. 51 ENVIRONMENTAL IMPACT STATEMENT

Sign-In Sheet

Vandalia Citizens Advisory Group (VCAG) Meeting

Tuesday June 11, 2013

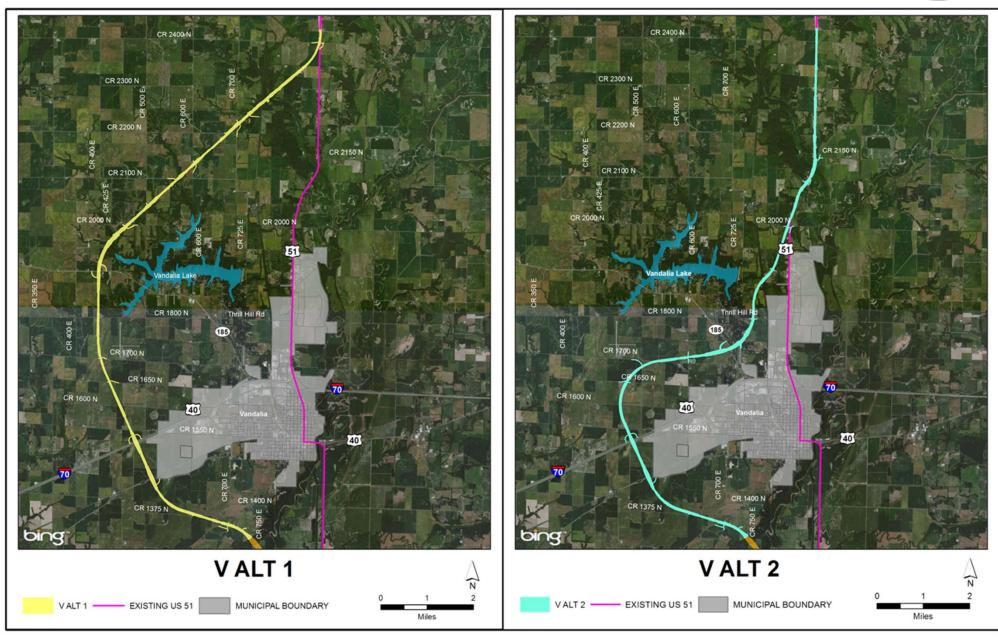
6:00 - 8:00 PM



| NAME | ORGANIZATION | ADDRESS | PHONE | E-MAIL |
|--------------|--------------|---------------------|----------------|----------------------|
| Canet Bright | TAR | RR3 Box589 Vandalie | Col 8 283-8721 | j brightenwcable.net |
| | | | | |
| | | | | |
| | | | | |
| | | | | |
| | | | | |
| | | | | |
| | | | | |
| | | | | |
| | | | | |

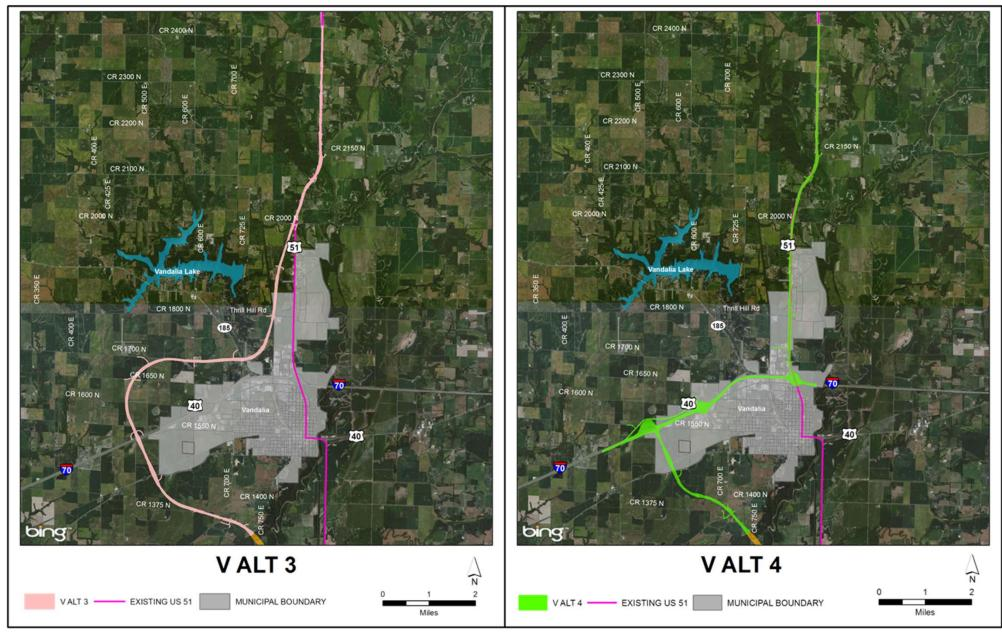
Remaining Alternatives Near Vandalia





Remaining Alternatives Near Vandalia





Design Characteristics and Resource Descriptions for Vandalia

Design characteristic criteria and resource descriptions, sources of data, and methodology of impact assessment is listed below.

Design Characteristics

Length of Roadway

The total length of each alternative was measured in miles.

Right-of-Way Required for Construction

Total right-of-way (ROW) acquisition was calculated for each alternative. The total includes area that is in existing ROW.

Number of Interchanges

The number of interchanges proposed for each alternative was counted.

New Impervious Area

The new area of pavement required to construct each alternative was calculated. The area of pavement included the pavement required for the mainline roadway, collector distributor roadways, and all interchange ramps. All areas were calculated by measuring the length of each type of roadway and multiplying by its width. The widths for each type of roadway were determined from the IDOT BDE and included the inside and outside shoulders.

As the amount of impervious area increases, storm water quality may decrease, and the quantity may increase, which can have a negative effect on surrounding ecosystems. The total area of new pavement required was calculated to determine the amount of new impervious area that will be constructed for each alternative. This was determined by subtracting out the area of existing roadway pavement from the area of total pavement.

Estimated Cost

The estimate includes the cost of pavement, intersections, ROW, grade separations, interchanges, and drainage structures.

Social/Economic Criteria

Total Residences Displaced

Homes were identified within the alternative limits based on information from ESRI (Environmental System Research Institute, Inc.) data, Google Maps, and public feedback. Buildings were located by the project team using 2008 aerial photography and verified with field visits. The buildings identified as residences were compared to business and public facility buildings in order to remove duplicates.

A residence was considered impacted if any part of the building structure is located within the alternative limits. Only the residential structure was counted as being impacted; freestanding garages or other

structures on the respective property were not counted as impacted. Residential buildings under construction were counted. Farmsteads were included in the count of residential buildings.

Businesses Displaced

Commercial buildings were identified within the alternative limits based on information from ESRI (Environmental System Research Institute, Inc.) data, Google Maps, and public feedback. Buildings were located by the project team using 2008 aerial photography and verified with field visits. The buildings identified as businesses were compared to residences and public facility buildings in order to remove duplicates. A commercial property was impacted if any part of the building structure is located within the alternative limits.

Agricultural Criteria

Agricultural Soils

Agricultural soil is land within the proposed right-of-way that is currently used or could potentially be used as agricultural land. These areas do not include land within the proposed project right-of-way that is paved, covered by water, or urban development.

The digital format Natural Resource Conservation Service (NRCS) soil maps for each county were used to measure agricultural soil impacts. In characterizing impacts to prime farmland, any agricultural land within the alternative footprint was measured and rounded to one acre.

Farm Severances

Severed farm operations occur when a new roadway divides a farm either laterally or diagonally, and separates one or more tract from others within a single farm operation. If an alternative takes farm land on the edge or perimeter of a farm tract, this is not a severance. Farm tracts were obtained from the U.S. Department of Agriculture.

In characterizing impacts to farm severances, if any portion of the alternative severs the parcel and the severance results in less than 25% of a parcel separated from the remainder of the parcel, it is counted as one impact. A severance was determined if a proposed alternative bisected a tract and resulted in two unconnected tracts. A severance was also determined if greater than 1/3 of the tract was taken by a proposed alternative.

Affected Farms

Farms affected are tracts that are either completely taken by a proposed alternative or less than a 1/3 of a tract was taken by a proposed alternative but the tract is not severed. Farms otherwise affected also included severed tracts where the resulting farmable area was less than 5 acres

Total Adverse Travel between Split Farm Parcels

Adverse travel occurs when a new roadway causes additional travel distance from one part of a farm operation to another part. Added travel is typically caused by severance of a farm operation by a new roadway or by a road closure, and is calculated as the one-way mileage per field visit. Adverse travel equals the old trip distance minus the new trip distance times two. This represents one round trip per year.

Prime Farmland

The Code of Federal Regulations (CFR) Title 7, Volume 6, Section 657.5(a) defines prime farmland as land that has the best combination of physical and chemical characteristics for producing food, feed, forage, fiber, and oilseed crops and is also available for these uses. Prime farmland does not have to be cleared; however, it cannot be urbanized, paved, or permanently under water.

The digital format Natural Resource Conservation Service (NRCS) soil maps for each county were used to measure potential prime farmland impacts. The digital soil maps identify each soil type designated as prime farmland. In characterizing impacts to prime farmland, any soil type designated as prime farmland within the alternative footprint was measured and rounded to one acre. Developed areas, including existing roadway under pavement, are not considered prime farmland and were subtracted from the total acreage.

Statewide and Local Important Farmland

Farmland of Statewide Importance is farmland other than Prime Farmland that is of statewide or local importance for the production of food, feed, fiber, forage, or oilseed crops, as determined by the appropriate State agency. Important farmland includes prime farmland soils with steep slopes or eroded farmland

The digital format Natural Resource Conservation Service (NRCS) soil maps for each county were used to measure potential important farmland impacts. The digital soil maps identify each soil type designated as important farmland. In characterizing impacts to important farmland, any soil type designated as important farmland within the alternative footprint was measured and rounded to one acre. Developed areas, including existing roadway under pavement, are not considered important farmland and were subtracted from the total acreage.

Noise Impacts

Residences, Classrooms, or Churches with Noise Impacts

Highway noise depends upon four main factors: the number of vehicles present, traffic speed, the number of large trucks present, and the distance from the highway. A noise impact occurs when the NAC (Noise Abatement Criteria) (the noise level at which a barrier must be considered) is approached, met, or exceeded. The NAC classify impacts where noise levels interfere with human speech, and differ by land use. The NAC is approached at a level of 66 dB(A) for residential locations, which is comparable to normal speech at a distance of three feet. A noise impact can also occur if the noise levels increase by greater than 14 dB(A) from the existing condition to the future Build condition. For example, if noise outside a residence (NAC B) is currently at 40 dB(A), and noise is projected to be 55 dB(A) at that location after the project is built, then noise abatement will be considered although 55 is below 66 dB(A).

Natural Resource Criteria

Forests

Forested areas were identified within the alternatives using an aerial map. In characterizing impacts to forested areas, any forested area within the footprint was measured and rounded to one half acre.

Large Forest Stands

Large forest stands are contiguous forests 20 acres or more in size. These areas were identified within the alternatives using an aerial map.

Protected Species

Protected species are threatened and endangered (T&E) species and all types of plants and animals which face possible extinction in the near future if steps aren't taken to protect them. These species are protected by both state and federal laws, such that avoidance of these resources is required to the maximum extent possible. T&E species were surveyed by the INHS during field visits.

Special and Protected Lands

Illinois Natural Area Inventory Sites

Illinois Natural Area Inventory (INAI) sites are protected by the State of Illinois and may include threatened and endangered species within their boundaries. State laws have been established to define and protect these areas. Known INAI sites within the project area include Ramsey Creek and the Vandalia Geologic Area.

The Vandalia Geologic Area is located north of the Vandalia corporate limits and south of Thrill Hill Road. The designated INAI area is part of a larger formation that begins near Vera, IL and extends south to Carlisle Lake. A preliminary investigation into the nature of the site is available under separate cover. Based on the investigation and coordination with the Illinois Department of Natural Resources (IDNR), complete avoidance of this site is not necessary if the integrity of the site can be maintained. Therefore, alternatives that traversed the southeast corner of the INAI site are feasible.

Water Resources Criteria

Surface Water Crossing

Streams crossed by the alternatives were identified for purposes of providing a measure of water quality impacts. Each stream may have more than one crossing by the same alternative and each crossing is counted individually.

Private Water Well

Drinking water supplies represent groundwater and surface waters used as a supply of potable water. The main supply of drinking water for users within the cities of Normal and Bloomington limits is provided by Lake Bloomington, Evergreen Lake, and fifteen groundwater wells. Private wells provide potable water for residences located outside the Bloomington and Normal city limits. Sources of data used to identify drinking water supplies included Source Water Assessment Summary Fact Sheets from the IEPA website as well as the ISGS water well database.

In characterizing impacts to drinking water supplies private wells were identified within the ROW and within the setback zone to assess potential impacts. A setback zone is a geographic area containing a public or private well with restrictions on land uses within that zone to protect water supply—400 feet for public water supplies and 200 feet for private wells. Private wells within the ROW will be properly abandoned in accordance with state requirements.

Wells that can potentially be affected by a new roadway would be those within 200 feet of the roadway and are shallow, improperly cased, or directly hydraulically connected to highway runoff. For these wells there is the possibility of increased chlorides in the groundwater. Additionally, where shallow ground water aquifers exist, the direction and supply of groundwater must be maintained. The private wells within the ROW and 200-ft setback zone impacted were counted.

Floodplain

Floodplains are low-lying areas that often flood after storm events. The regulatory (100-year) floodplain is the portion of subject to floodplain laws, regulations, and ordinances. Executive Order 11988 (Protection of Floodplains) requires federal agencies to avoid to the extent possible the long and short-term adverse impacts associated with the occupancy and modification of floodplains, and to avoid direct and indirect support of floodplain development when a practicable alternative exists. Floodplains within the alternatives have been identified by the Federal Emergency Management Agency (FEMA). Flood Insurance Rate Maps (FIRM) maps were obtained from FEMA for each county. Linear feet of floodplains crossed and total number of floodplains crossed were counted for each alternative.

Wetlands

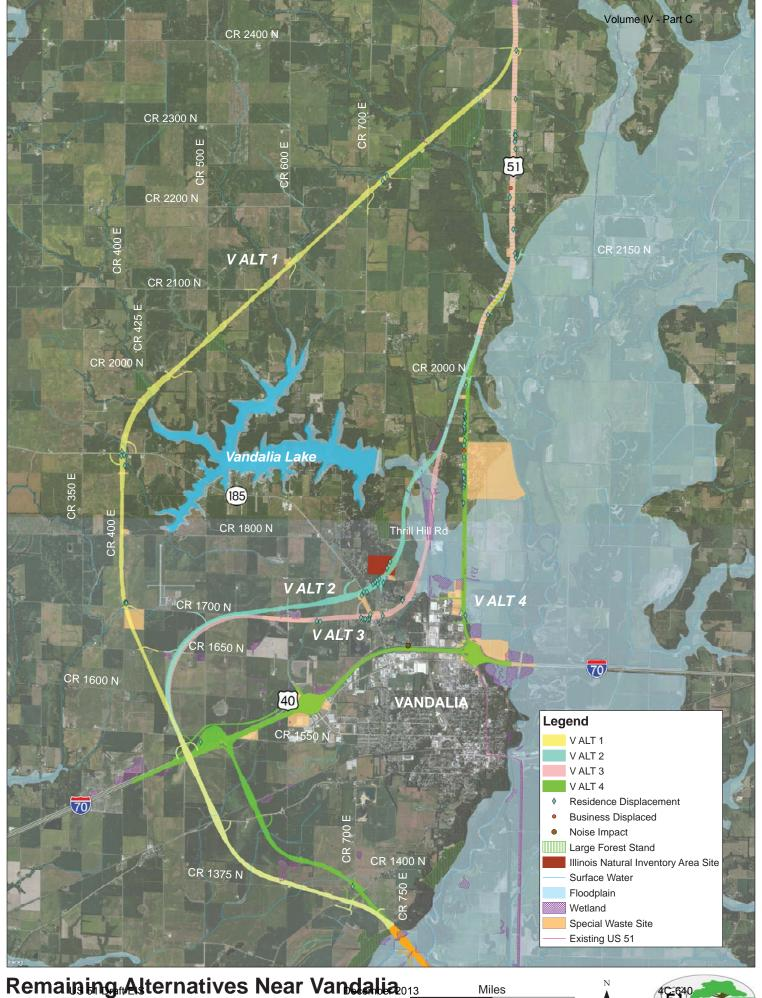
The U.S. Army Corps of Engineers (USACE) (Federal Register 1982) and the U.S. Environmental Protection Agency (Federal Register 1980) jointly define wetlands as: "Those areas that are inundated or saturated by surface or ground water at a frequency and duration sufficient to support, and that under normal circumstances do support, a prevalence of vegetation typically adapted for life in saturated soil conditions". Wetlands include forested areas, wet meadows, and a variety of habitats exhibiting the hydrology, soils, and vegetation required by the USACE.

Executive Order 11990 (Protection of Wetlands) requires federal agencies to avoid to the extent possible the long and short-term adverse impacts associated with the occupancy and modification of wetlands, and avoid direct and indirect impacts whenever there is a practicable alternative. Avoidance of wetlands was of first importance in evaluating alternatives. Minimizing wetland impacts was an important criterion in evaluating alternatives. In characterizing impacts to wetlands, any wetland area within the footprint was measured.

Special Waste Sites

Special wastes are regulated by the Illinois Environmental Protection Agency (IEPA) and also include a variety of waste materials, such as potentially infectious medical waste, pollution control waste, or industrial process waste, or petroleum contaminated soils. Special waste must be managed and disposed of properly to protect human health and the environment. Special waste sites affect construction projects because of high clean-up costs and safety hazards through exposure and material handling.

The Illinois State Geological Survey (ISGS) completed a database search of special waste sites in the study area. In characterizing impacts to special waste, any special waste site that lies within the alternative footprint is counted as one impact.



Remaining Alternatives Near Vandalia Miles

June 11, 2013

Miles





US 51 Draft Environmental Impact Statement (DEIS) Vandalia Alternative Impact Summary Table

| Design Characteristics and Environmental | R | emaining | Alternative | es |
|--|---------|----------|-------------|---------|
| Resources Affected | V ALT 1 | V ALT 2 | V ALT 3 | V ALT 4 |
| Design Characteristics | | | | |
| Length of Roadway (miles) | 14.6 | 14.3 | 14.8 | 14.3 |
| Right-of-Way Required for Construction (acres) | 804.1 | 761.4 | 760.8 | 760.7 |
| Interchanges (number) | 0 | 0 | 0 | 3 |
| New Impervious Area (acres) | 157.8 | 139.3 | 138.1 | 130.9 |
| Estimated Cost (millions) | \$115.2 | \$116.3 | \$119.1 | \$165.1 |
| Social/Economic Resources | | | | |
| Total Residences Displaced (number) | 9 | 24 | 25 | 38 |
| Businesses Displaced (number) | 0 | 1 | 1 | 2 |
| Agricultural Resources | | • | | |
| Agricultural Soils (acres) | 500 | 433 | 408 | 279 |
| Farm Severances (by tract) | 39 | 29 | 26 | 14 |
| Affected Farms (number) | 78 | 84 | 84 | 67 |
| Total Adverse Travel between Split Farm Parcels, Based on One Round Trip for each Operator (miles) | 30.6 | 4.8 | 3.3 | 1.5 |
| Prime Farmland (acres) | 351 | 284 | 294 | 210 |
| Statewide and Local Important Farmland (acres) | 120 | 127 | 97 | 49 |
| Noise Impacts | | | | |
| Residences, Classrooms, or Churches with Noise Impacts (number) | 0 | 0 | 0 | 1 |
| Natural Resources | | | | |
| Forest Impacts (acres) | 92 | 34 | 32 | 39 |
| Large Forest Stands Impacted (acres) | 30.77 | 0.77 | 0.77 | 0.77 |
| Protected Species Potentially Affected (number) | 1 | 1 | 1 | 1 |
| Special and Protected Lands | | • | | |
| Illinois Natural Areas Inventory Sites Affected (number/acres) | 0 | 1/ 11.5 | 0 | 0 |
| Water Resources/Quality | | | | |
| Surface Water Crossings (number) | 19 | 10 | 10 | 7 |
| Private Water Wells Displaced / Within 200 feet (number) | 4/1 | 4/13 | 7/17 | 6/10 |
| Floodplains | | | | |
| Floodplain Crossed (feet) | 0 | 2,415 | 7,750 | 9,410 |
| Floodplain Crossed (number) | 0 | 2 | 2 | 2 |
| Wetlands | | | | |
| Wetland Impact (acres) | 1.3 | 2.7 | 15.3 | 4.8 |
| Wetland Impact (number) | 5 | 10 | 12 | 15 |
| Special Waste Sites | | | | |
| Special Waste Sites Affected (number) | 4 | 3 | 3 | 17 |

Fold Back Second

Don Dolly 220X Kim Dr. Vandalia IL 6247

CHAPPAUSE IL 618

THE MENTAL CONTRACTOR OF THE PARTY.



Clark Dietz, Inc. Attn: Jerry Payonk, P.E. 125 West Church Street Champaign, IL 61820



Fold Back First

comments:

M conclusion, it just seems that VALT I accomplished what the planning trans set out to do - expandence USSI, ending up west of Vandala for unvarie development, white at the same time presuring Vandalia's residential areas and having TAR LESS exercions mental empiret and loss of preparty tal wermes.



Name:

COMMENT FORM

Vandalia Citizens Advisory Group Meeting June 11, 2013

Please use this comment form to provide input on the information presented tonight. Your comments and opinions are an important part of this project and you are encouraged to provide them in writing today or soon after this meeting. Comments can be returned via mail (see reverse side of sheet), email (US51EIS@clark-dietz.com), or fax (217-373-8923). Please submit comments no later than **June 25**, **2013**.

Dolly Phone: (6/8) 283-2953

| Address: | First name | Kim DY | • | Email: | bearingsplus@gmail.com |
|--------------|---------------------------|---|--|-------------|--|
| | Number and street | ia IL | 62471 | | 3 , 3 |
| | City | State | ZIP code | | |
| | | *************************************** | | | |
| | | | rning V Alt 1, V Al ward as the Preferi | | and V Alt 4. Please state clearly which ative and why. Refer to the summary table of |
| | mpacts to support orm. | your decision. Ge | neral comments abo | out the pro | pject can be written on the back page of this |
| , | | a all the inf | 0 J 100% no | whelm | imply dul that V ALT 1 |
| e. V | | • | anclatia and g | | , , , |
| dous | ń ⁻ | oute for ma | 4.3 | 7 | |
| | the miliar | e is esser | truly the a | me | |
| 0 | it is the | - 28AST CIA | <u> </u> | | |
| 3 | the spiril | limit war | Whe courter | , mal | ing by faster transact |
| <u> (1)</u> | it distribe | | up the l | <i>'</i> . | sidences and businesses |
| 0 | <u>an Dhusch Ke</u> | t disturb & | Le aquafer : | thut fe | ule assidental Wells durity |
| | with of IT | | | | |
| (<u>6</u>) | /I | No floraplu | | - 1 | |
| (<u>1)</u> | 9) . 1 | ~ / | sulch la CHG | | 1 |
| D | 1. | - 41 | tute would | , | bar LESS proporty tay los |
| | 5 city 100 | 1 | * | clentio | <i>J</i> 0 |
| (<u>9)</u> | V ALT 1 | | e intact the | 7 | |
| | 1 1111 | durauna | along sou |) | Zent Drure, (Van Valia |
| <u></u> | V ALT 1 | 1 | liast but | ancl i | anch , t |
| | GNELLIN | | able Lend i | t essi | 0 / |
| 1 | enuae et | | roun Hat | | ià a vous high water lable |
| / | i seldino | in of of | ٠1 | <u> </u> | end to take much cles sing |
| H | s hit water | 200 | the wills | 4 | TRY Sheellow). |
| | | U | | RY | JER PLEASE |
| | | | | <u> </u> | • |



Please check here if additional comments are listed on reverse side.

Illinois Department of Transportation



COMMENT FORM

Vandalia Citizens Advisory Group Meeting June 11, 2013

Please use this comment form to provide input on the information presented tonight. Your comments and opinions are an important part of this project and you are encouraged to provide them in writing today or soon after this meeting. Comments can be returned via mail (see reverse side of sheet), email (US51EIS@clark-dietz.com), or fax (217-373-8923). Please submit comments no later than June 25, 2013.

| Name: | RANDY First name | EDWARPS Last name | Phone: (618) 267-2981 |
|----------|--------------------------|--|--|
| Address: | First name | cth ST Api. No. | Email: rudjana @ HoTMAIL.com |
| | VANDA LIA | API. NO. | |
| | City | State ZIP code | |
| P | lease provide your con | nments concerning V Alt 1, V | Alt 2, V Alt 3, and V Alt 4. Please state clearly which |
| a | Iternative you prefer to | be carried forward as the Prefe | erred Alternative and why. Refer to the summary table of |
| fe | orm. | | bout the project can be written on the back page of this |
| | I think the | most important | factor to be considered is |
| | | | displaced as this causes the |
| | nost distres | ss to families. T | The loss of prime form land |
| | s a serious | consideration, b | out when weighed against homes, |
| | tis the less | er of the two. | , |
| | | | |
| | Therefore, | 1 think that V | ALT 1 is my choice of the. |
| _ | four preser | nted. | • |
| | | | |
| | | | |
| _ | | | |
| | | | |
| * | | | |
| | | | |
| | | ************************************** | |
| | | | |
| - | | | |
| | | | |
| | | | |
| | | | |
| | | | |
| | | | |

Illinois Department of Transportation

US 51 Draft EIS

December 2013

Page 1


4C-644

☐ Please check here if additional comments

are listed on reverse side.



Fold Back Second




CHAMPAIGN ILGIS:

DECEIVED JUN 28 2013

4C-645

Clark Dietz, Inc. Attn: Jerry Payonk, P.E. 125 West Church Street Champaign, IL 61820





COMMENT FORM

Vandalia Citizens Advisory Group Meeting June 11, 2013

Please use this comment form to provide input on the information presented tonight. Your comments and opinions are an important part of this project and you are encouraged to provide them in writing today or soon after this meeting. Comments can be returned via mail (see reverse side of sheet), email (US51EIS@clark-dietz.com), or fax (217-373-8923). Please submit comments no later than June 25, 2013.

| Name: | DeNNis | GRAUMENZ | | Phone: | (618) 292-0011 |
|---|--------------------|--------------|---------------------------|--------|----------------|
| Address: | First name RR3 Box | Last name | | | - C () - C |
| , | Number and street | | Apt. No. | Linain | |
| | VANDALIA City | アム・ State | 6247 / ZIP code | | |
| | | | | | |

Please provide your comments concerning V Ait 1, V Ait 2, V Ait 3, and V Ait 4. Please state clearly which alternative you prefer to be carried forward as the Preferred Alternative and why. Refer to the summary table of impacts to support your decision. General comments about the project can be written on the back page of this form.

| torm. |
|--|
| I love VALT I because it was my idea to go west of The loke for expansion. It is the least expansion and least linguet and trouble for every one. VALT 2 would be my second choice it |
| for expansion. It is the least examine and least linguet and |
| trouble for every one. VALT 2 would be my second choice it |
| vould Catch all the 185 south bound trollie and direct it |
| efore it got to my house - less troffic for us. |
| (Att 3- this is my least deslighte because it would go |
| post our fedroom window and remone my neighbors |
| VALTE 4 T & O 18 to al impact on business and |
| VALT 4 I feel se too much import on business and familles by the Cour. center. too much trouble for |
| la pare and ex |
| The Contract of the Contract o |
| |
| |
| |
| |
| |
| |
| |
| |
| |
| |
| |
| |

| Please check here if additional comments |
|--|
| are listed on reverse side. |



| | Clark Dietz, Ir Attn: Jerry Pay 125 West Ch Champaign, I | yonk, P.H. JUN 1 4 2013 urch Streets | PLACE STAMP HERE US POS |
|----------------------------|---|---|----------------------------------|
| | | | , |
| Fold Back First | 61020\$7251 CO15 | | |
| Fold Back First Comments: | | | |
| | | | |
| | | | |



COMMENT FORM

Vandalia Citizens Advisory Group Meeting June 11, 2013

Please use this comment form to provide input on the information presented tonight. Your comments and opinions are an important part of this project and you are encouraged to provide them in writing today or soon after this meeting. Comments can be returned via mail (see reverse side of sheet), email (US51EIS@clark-dietz.com), or fax (217-373-8923). Please submit comments no later than June 25, 2013.

| Name: | | | | Phone: _(|) | |
|----------|---|--|--|-----------------|----------------|---|
| | First name | Last name | | | | |
| Address: | | | | Email: | | |
| | Number and street | | Apt. No. | <u></u> | | |
| | *************************************** | | | | | |
| | City | State | ZIP code | | | |
| a iı | lternative you prefer | to be carried forwar | d as the Prefer | red Alternative | and why. Refer | ease state clearly which to the summary table of on the back page of this |
| | | · · · · · · · · · · · · · · · · · · · | | | | |
| | | and the second second | was the Ti | | | · · · · · · · · · · · · · · · · · · · |
| | | | | | | |
| | | | · | | | |
| | | | | | | |
| | | | | | | |
| | | | į. | | | |
| | , week | and the state of t | and the second of the second o | | | |
| | | | | | | |
| | | | , | | | |
| *** | | | | | | |
| · | | | | . 101 | · | |
| | , | | | ····· | | |
| ******* | | · | | | | |
| | | | | | | |
| | | | | | | |
| | | | | | | |
| | | | | | | |
| | | | | | | |
| | | | | | | |
| | | | | | | |
| | | | | | | |

☐ Please check here if additional comments are listed on reverse side.

Illinois Department of Transportation

My comments begin by eliminating V alt 2 and V alt 3. The residential impact is too severe with 24 and 25 residences being eliminated.

Originally, I was in favor of V alt 4 as it would utilize the existing 51 corridor and tie directly in with I-70. The residential impact is even greater at 38 homes being displaced. I have eliminated this alternative.

Therefore, my choice is V alt 1. As a banker with a strong ag background I am disappointed with the number of displaced prime farmland acres and as important, the number of affected farms and farm severances. But when you consider that this project for Vandalia may not come to fruition for 20-30 years, this choice becomes more obvious. And that explanation is centered around the community's growth potential in the next 20-30 years. The greater Vandalia community cannot expand to the east and south east due to the Kaskaskia river and the most logical expansion is the area to the west and north west. Valt 1 allows for that potential growth.

With regard to V alt 1, if chosen, consideration should be given to a full interchange complex to tie in with I-70. In all the meetings, I do not feel that this was discussed enough. For example, can an interchange be located north of I-70 near CR 1700 and the Vandalia airport? Regardless of any arguments, the future impact of V alt 1 becomes even more valuable and effective with a west interchange of some significance.

Also, there has been discussion regarding V alt 1 diverting business from Vandalia. For travelers from the north and south heading to St. Louis, that may be true. However, for travelers going north and south, they may choose to take the direct route of 51 through town because of the far west route of V alt 1. The same would be true for those north and south travelers heading east to Effingham.

Thank you for the opportunity to participate in this process. I am available at 618-283-1141 and echappel@thefnb.com should any of my comments require clarification or additional discussion.

Ernie Chappel, RR2 Box 234 B, Ramsey, Illinois 62080 or % First National Bank, 432 W. Gallatin, Vandalia, II., 62471



COMMENT FORM

Vandalia Citizens Advisory Group Meeting June 11, 2013

Please use this comment form to provide input on the information presented tonight. Your comments and opinions are an important part of this project and you are encouraged to provide them in writing today or soon after this meeting. Comments can be returned via mail (see reverse side of sheet), email (US51EIS@clark-dietz.com), or fax (217-373-8923). Please submit comments no later than **June 25, 2013.**

| Name: | First name | EMPRICK Last name | | Phone: _(| 618) 283-914 | 4 | |
|---------------------|---|---|------------------------------|--|--|--|--------------------------------|
| Address: | Number and street City Sox Condalia | 966 TL State | Apt. No. 1024 1 1 ZIP code | Email: _/ | larry 33 las @ | yahoo com | |
| al in | Iternative you prefer | to be carried forwa | ard as the Prefer | red Alternativ | e and why. Refer t | ase state clearly whi o the summary table n the back page of t | of |
| Jopland af | pefer Vact tons. althous fected fains nount of we ternatives. | Lio legin of it does tol is loss than tlands, bo Beit, in s | n ad-21 | alt. 3 | is the local and the state of t | the niember of inguits the d in the other | of the Least 3 t Val |
| 00 4) 4) 1 | ver the ather isplaced. Il x the reside umber is n the number | e numbers ences are de early 3x g | are not included of wells of | use of the even of alt 4 s alt 2 or | he mumber of love to lack in pedied vers alt. 3 in on alt 3 | Leoidence hother Ma us alt I as is choosen, is significa | enel the Cinel the Cinel |
| af | no dræwl noeveloged feets læs for | land sathe | at 2 and a thun a actenão | d all 3 Iromes twes 2 | akknad 9 puvat 43. | twe I take | s_ noit _ |
| | | | | • | | | _ _ _ |

Please check here if additional comments are listed on reverse side.

Page 1



RAG Meeting #1 August 21, 2008

US 51 Partners, A Joint Venture



August 12, 2008



Re:

US 51 Environmental Impact Statement Project

Regional Advisory Group Meeting #1- August 21, 2008

Dear

Thank you for volunteering to participate on the Regional Advisory Group for the US 51 Environmental Impact Statement project. The Regional Advisory Group, or RAG, is made up of representatives of the project's five Citizen's Advisory Groups, or CAG, and other regional stakeholders. CAG's in Ramsey, Vandalia, Vernon/Patoka, Sandoval, and the Centralia area have each met three times and have provided input on issues specific to their individual communities. The RAG will assist the project team in looking at the project from a regional perspective. The first meeting of the RAG will be held on August 21, 2008 from 6:00-8:00 PM at the Holiday Inn Express in Vandalia (21 Mattes Avenue, Vandalia, IL 62471).

The enclosed folder contains a project map, a project process diagram, and participation ground rules. A summary of the CAG work to-date is also included for your reference. We ask that you bring your folder to the meeting as we will review and discuss many of the items included. The meeting will be a workshop type format and will begin promptly at 6:00 PM.

If you have any questions, please don't hesitate to contact us either by phone (217-373-8945) or by E-mail (US51EIS@clark-dietz.com). Again, we thank you for taking the time to participate in the study and look forward to seeing you on the 21st.

Sincerely,

Jerry Payonk Project Manager

cc: file, Matt Hirtzel (IDOT)

US 51 Partners, A Joint Venture Clark Dietz, Inc. and HDR Engineering, Inc. 1817 South Neil Street Suite 100 Champaign, IL 61820





Regional Advisory Group Agenda Meeting #I Topic: Regional Context and Problem Statement

- I. Welcome
 - a. Purpose of Meeting
 - b. Introductions
- 2. Review
 - Stakeholder Involvement Diagram, RAG responsibilities, timelines,
 decision processes, ground rules
- 3. CAG Meeting Recaps
- 4. Regional Context and Problem Statement
- 5. Close and Housekeeping



Regional Advisory Group Meeting # 1

6:00 – 8:00 P.M. August 21, 2008

Sign In Sheet



| NAME | ORGANIZATION | ADDRESS | PHONE | E-MAIL |
|----------------------|--------------|--|------------------------------|--|
| · Tom Buyers | SWCD | Salem, IL | 618-175-8900 | beyers 16 hotmail, con |
| · Bruce Geary | Centralia | P.O. Prawer D Centralia, IC | 618-532-2228 | bruceg edbge. Net |
| B.11 Sprehe | Centralia | 15 CLEAR CAICE CENTRACIA | 618 532 1734 | billsprehoechantenno + |
| Keith + Janet marley | Sandala. | Q.Q.#3 Bof37 Vandalia, JA) 43/ W Halleli Mandalia | 418-283-3187 418-283-1152 | Keithmanley Rearthlink. net Econ de VO Youdalia |
| Fred Wallser | SCIPPIE | Solem Mucos | GIB 548-4234 | freduzikova TO Joho. com |
| -MARTY HALLUIN | | GGZ USHWY 50 SANDOUAL | 68-560-2066 | MOOKSNOBOZOS@ |
| | | | | |
| | | | | |
| | | | | |



Regional Advisory Group Meeting #1

6:00 – 8:00 P.M. August 21, 2008

Sign In Sheet



| NAME | ORGANIZATION | ADDRESS | PHONE | E-MAIL |
|-------------------------|--|---|--|---------------------------|
| -RICK KRETZER | SANDOVAL | 501 N. CLAY ST. SANDOVAL, IL 62882 | 618 - 337-5569 | PRKRETZER @ AOL, COM |
| *Terry Sarko | 12 Dept of Agriculture | State Fairgrounds Springfield, 14 62794-92 | 81 217.785.4458 | Terry Sarko@illinois.gov |
| TONY PALS | FAYETTE CO. SWUD | VANDALIA, IZ | 618-283-1095, x3 | tony-pals@il.nacdnet.net |
| 'Ken C CRIPE | Fayette Co Farm Byreau | POBOX96 Vandala, IC 25607 U.S. Hwy. 50 | 618-283-1406 | CRIPEGRA @ Swetland. Net |
| Koberta Kannall | | Conlyle, Sl 62231 | 618-226-3574 | RK3574@frontiernet.net |
| · Ku Marghel | FAYETT- O. F.B. | 1486 Deer Creek | | |
| John Van Schoyell | MPL Patoka | Patoka IL | 618-267-7745 | JKJSI@ Frantier Nat - Wet |
| NANCY DYKSTRH | MARION CO ABSTRACT | 5767 pope Rd Sandovol | 618-339- 3 434 cell 618-432-7142 | NDYKSTRAMILRESERVICES.COM |
| Para HALL Ricky Cottman | REP. RON STEPHENS LITY of Vandalin Mayor | Rt3 Box 785 Vandalia | 618-283-1152 | ron@repstephens.com |
| May Collman | city is a unagriss. I ago | | VIV | |

US 51 Partners, A Joint Venture



Regional Advisory Group (RAG) Ground Rules

- All input from all participants in the process is valued and considered.
- All participants must come to the process with an open mind and participate openly and honestly.
- All participants in the process must treat each other with respect and dignity.
- The project must progress at a reasonable pace, based on the original project schedule.
- All decisions made by the Illinois Department of Transportation (IDOT) must be arrived at in a clear and transparent manner and the stakeholders should agree their input has been considered.
- The role of the RAG is to advise the Project Study Group (PSG), which will make the ultimate decision on the project. A consensus of RAG concurrence on project choices is sought, but the ultimate decision remains in the hands of the PSG and the State of Illinois.
- The list of RAG members is subject to revision at any time as events warrant.
- Members of the media are welcome to attend the meetings as observers, not participants in the process.

If you wish to contact us any time during the project, you can do so through the following methods:

US 51 Comment Line: 217-373-8951

E-mail: US51EIS@clark-dietz.com.

US 51 Partners, A Joint Venture Clark Dietz, Inc. and HDR Engineering, Inc. 1817 South Neil Street Suite 100 Champaign, IL 61820



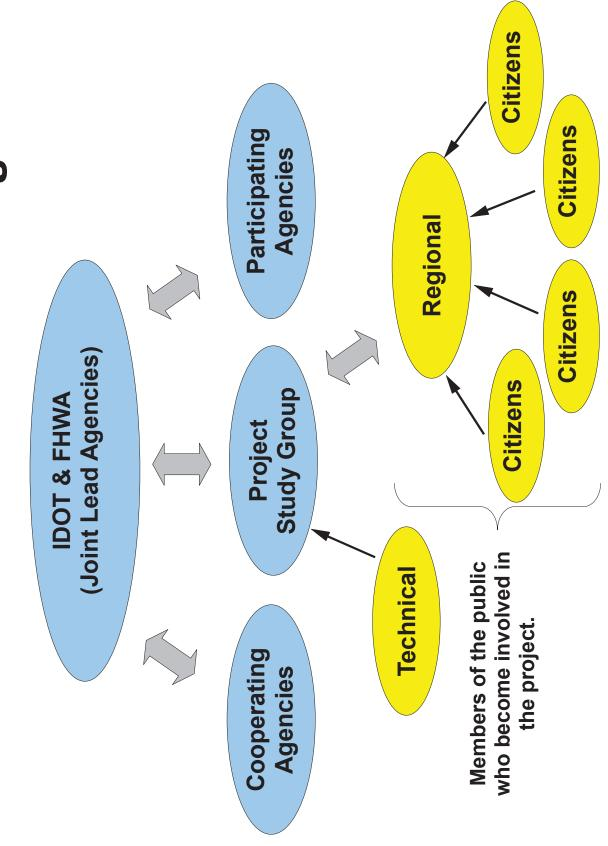
Problem Statement Compilation

The existing US 51 highway does not provide an easy and safe connection between local communities and commercial centers or a (good way for long distance travel/means for efficient travel.)

The existing US 51 highway hinders the movement of travelers, people, goods, services, and commerce north of Centralia, and (possibly) limits future tourism, business, residential commercial, industrial, and tax base expansion.

The existing US 51 highway is potentially unsafe at some locations for cars, trucks, busses, pedestrians, bicycles and farm equipment, and other forms of transportation to cross, access and be on the road at the same time.

Stakeholder Interaction Diagram



RAG Meeting #2 November 18, 2008 November 5, 2008

Re: US 51 - Regional Advisory Group Meeting # 2

We have scheduled our next Regional Advisory Group Meeting # 2 for Tuesday, November 18, 2008. The meeting time will be 6:00 to 8:00 PM at the Ramada Inn in Vandalia, 2707 Veterans Avenue, just off Exit 61. There will be signs posted for the meeting room location. Please try to arrive on or before 6:00 PM.

For this meeting, we wish to go over some engineering basics, environmental issues, and land acquisition considerations. We also hope to start brainstorming on preliminary corridor locations. This portion of the meeting will be similar to a CAG # 4 that some of you may have attended.

If you can make the meeting, please remember to bring your black RAG folder.

If you have any questions, please contact us either by phone (217-373-8945) or by E-mail (<u>US51EIS@clark-dietz.com</u>). We will be getting in touch with you to verify your attendance. Thank you for taking the time to participate in the study and we look forward to seeing you on the 18th

Sincerely,

Jerry Payonk
Project Manager

cc: file, Matt Hirtzel (IDOT)



Regional Advisory Group Meeting Agenda Meeting #2 **Topic: Design Considerations and Preliminary Brainstorming**

- I. Welcome
 - a. Purpose and goal of today's meeting
 - b. Introductions and ice breaker
 - c. Project-to-date recap
 - Purpose & Need Problem STATOMONT
 Status of data collection
 Purpose and Need

 Purpose & Need Problem STATOMONT

 Purpose and Need Problem STATOMONT

 Purpose and Need Problem STATOMONT

 Purpose STATOMO
 - Purpose and Need
- 2. Environmental Considerations Presentation
- 3. Engineering Considerations Presentation
- 4. Land Acquisition Presentation
- 5. Brainstorming of potential alignments
- 6. What's next
 - a. Between meetings
 - Meet with stakeholders
 - Meet with PSG
 - Data Collection
 - b. Next CAG meeting
 - Present new data
 - Eliminate fatal flaws
 - Refine and add alternates as a group
 - Discuss criteria



Regional Advisory Group Meeting # 2

Vandalia - Ramada Inn

November 18, 2008 - 6:00 - 8:00 PM





| NAME | ORGANIZATION | ADDRESS | PHONE | E-MAIL |
|-------------------------|---------------------------|---|--------------|-------------------------------|
| Bruce Geary | | P.O. Drawer Centraha, Ic 62801 | 618-532-2228 | bruceg @ dbge. Net |
| Bill Sanche | | 15 CLEAR LAKE DR CFNTRALIA | 532-1734 | 6.71spreheechanten nat |
| TONY PALS | FAYETTE CO. SWCD | JANDALIA | 618-283-1095 | tony. palsail. nerdnet: net |
| Wes & Carolyn Green | | RR 2 Box 318B Romsey, III, 62080 | 618-423-9930 | hugreen@mail.com |
| Keith & Janet Manley | | G.Q. #3 Boy 37 Vandalia IX 62471 | 418-283-3187 | Keithmanley @ earthlink. net |
| Garn Mathias | | P.O. Box 80, Macon II 62544 | 217-855-9894 | Gary Ogry Mathies. com |
| Terry Sarlio | IL Dept of Agriculture | State Fairgrounds, Sold | 217.785.4458 | terry, sav ko@illinois.gov |
| Chet Burk | Mayor | 168-5. Race Vernon | 432-5369 | |
| L'OE NIEDERHOFER | E. Latte Dough | & GAYLA AVE CENTRALIA 1125 N Sangue | 618-322-4751 | joe, niederhofer@rhutasel.net |
| Kon Maighel | FAYETTE COUNTY FARM Baron | Vandalia | | |



Regional Advisory Group Meeting # 2

Vandalia - Ramada Inn

November 18, 2008 - 6:00 - 8:00 PM

Sign In Sheet



| NAME | ORGANIZATION | ADDRESS | PHONE | E-MAIL |
|----------------|-------------------|-------------|--------------|--------------------------|
| Jim DEGRE | PANA | BOX 13 PANA | 5623109 | PANATURA CONSOLIDATED NE |
| Sul Flethermon | Coty of Vandaling | | 418-283-2402 | |
| Tom Reyers | Marion Co SWCD | | 418-115-8900 | |
| | | | | |
| | | | | |
| | | | | |
| | | | | |
| | | | | |
| | | | | |
| | | | | |

RAG Meeting #3 April 13, 2009

April 2, 2009

Re: US 51 - Regional Advisory Group Meeting # 3

We have scheduled our next Regional Advisory Group Meeting for Monday, April 13, 2009. The meeting time will be 7:00 to 9:00 PM at the Kaskaskia College -Vandalia Campus, located at 2310 W. Filmore Street. There will be signs posted for the meeting room location. Please try to arrive at 7:00 PM. The starting time is a bit later than the previous meetings. We received some feedback that the prior 6:00 starting time was a bit early for some of you.

Our goal for the meeting is to identify corridors to move forward with from the numerous preliminary corridor alternatives we developed at our last meeting, in addition to corridors the CAG's developed.

If you can make the meeting, please remember to bring your black RAG folder.

If you have any questions, please contact us either by phone (217-373-8945) or by E-mail (<u>US51EIS@clark-dietz.com</u>). We will be getting in touch with you to verify your attendance. Thank you for taking the time to participate in the study and we look forward to seeing you on the 13th.

Sincerely,

Jerry Payonk Project Manager

cc: file, Matt Hirtzel (IDOT)

Regional Advisory Group Meeting Agenda Meeting #3 Topic: Corridor Review & Refinement

- 1. Welcome
 - a. Today's Meeting Objective
 - b. Meetings #1 & 2 Recap
 - c. Review of Problem Statement
- 2. Continued Corridor Development
 - a. Review of Preliminary Corridors developed by CAG
 - b. Corridor vs. Alignment
 - c. Fatal Flaw Review
 - d. Additional Engineering Considerations
 - e. Analysis Workshop
 - f. What's Next
- 3. Close

| Notes or questions: | Notes or questions: | | | | | | | | |
|---------------------|---------------------|--|--|--|--|--|--|--|--|
| | | | | | | | | | |
| | | | | | | | | | |
| | | | | | | | | | |
| | | | | | | | | | |
| | | | | | | | | | |
| | | | | | | | | | |
| | | | | | | | | | |
| | | | | | | | | | |
| | | | | | | | | | |
| | | | | | | | | | |



Regional Advisory Group Meeting # 3

Kaskaskia College – Vandalia Campus

April 13, 2009 - 7:00 - 9:00 PM





| NAME | ORGANIZATION | ADDRESS | PHONE | E-MAIL |
|----------------------|--|---|----------------|--------------------------------|
| Paraly Sheen | Celizer | RRZ Box 318B Panisey | 618-423-9930 | hwgreen (2, mai): Com |
| Devald Snyderput | | Transit | 217-433-2520 | ga=322 ducta @ concast. not |
| Keith + Janet manley | | QQ.#3-Bof 37- Vandalis | (418) 283-3187 | Keithmanley @ earthlink. net |
| Tom Beyers | SWED Marion Co | 2438 Ticklen Rd, Odin | | beyers 10@ hotmail.com |
| Phil Hagenfield | RT SI Coalition Homer (Hastaint Assoc | 5 North Country Club Rd | | phazentield@hlc11p.com |
| Fred Walker | SCIEPZIE | 120 S. Delmar Auc. Salum 12 62881 | 618 548-4239 | fredwalker 47@ yahao.com |
| 3.71 Sprehe | Contralia Ind | 15 CLEAR LAKEDR | 6185321734 | |
| JOE MIEDERHOFER | CENTRALIA, IL | 8 GAYLA AVE | 618-322-475 1 | Joe. niederhofe Grhutasel. net |
| Terry Sarko | 11 Dept of Agriculture | State Fairgrounds Springfield, 16 62794-9281 | 217.785.4458 | terry savko @ illinois gov |
| Bab JANNAII | An Com. | 25687 US Hu Corpu | 618 226 3574 | |



Regional Advisory Group Meeting # 3

Kaskaskia College – Vandalia Campus

April 13, 2009 - 7:00 - 9:00 PM

Sign In Sheet



| NAME | ORGANIZATION | ADDRESS | PHONE | E-MAIL |
|-----------------|----------------------------------|---------------------------------------|--------------|--------------------------------|
| Barbara Shute | Ramsey School Distrect | 716 W 6th Str. Lamsey | 618 792 4863 | 3 bshute Cramsey Fuyette Kail |
| RICK KRETZER | J | 501 N CLAY SANDOVAL | 618-339-5569 | |
| Ricky J Gothman | Conf of Vandalis | 2305 Koven Stord Vandalis | 618-283-1198 | |
| Ken C Cyce | Fam Burn Farmer | R.R.I POBOX 96 VANDALITA | 283-1406 | |
| TONY PALS | FAYETTE COUNTY SWCD | JOI S. THIRD ST VANNALIA, IL 62471 | 283-1095 | Tony-pals@il.nacdnet.net |
| Randy Prince | Greater Docater Chamber | Decater IZ 62528 | 217-422-220 | President @decaturchamber, com |
| Jain Schwarz | DUNN, COMPANY Rt 51 COALITION | 724 N. MEKBER ST DELATUR 62523 | 217 425,4444 | schwarzi edunnia.com |
| | | | | |
| | | | | |
| | | | | |

| | Question | 1 | | Question | 2 | | Question | 3 | Question 4 | | | Volume IV - Part C | | |
|----------------------------|-------------|----------|---------------------------------|--|------------|----------------------------|----------------------------|------------------------|--|---------------------------------|--|--|-------|--|
| meeting r | | | presentati | the length on and the aole accep | meeting as | - | feel that th its stated | ne meeting purpose? | What method is the most convenient for you to receive project information? | | convenient for you to receive project information? | | ou to | |
| Yes | No | Comments | Yes | No | Comments | Yes | No | Comments | MAIL | EMAIL | OTHER | COMMENTS | | |
| 1 1 1 1 1 1 | 1 | | 1 1 1 1 1 1 1 | | | 1 1 1 1 1 1 | | | 1 | 1 1 1 1 1 1 1 | | Gerald Snyder GOOD MEETING 2nd Monday of month conflicts with Village Meeting GOOD MEETING | | |
| 8 88.89% | 1 11.11% | | 9 100.00% | 0.00% | | 9 100.00% | 0.00% | | 1 11.11% | 8 88.89% | | | | |